

Beacon to Beacon Guide

Great Sandy Strait

Published by

Maritime Safety Queensland

© Copyright The State of Queensland (Department of Transport and Main Roads) 2021



To view a copy of this licence, visit https://creativecommons.org/licenses/by/4.o/

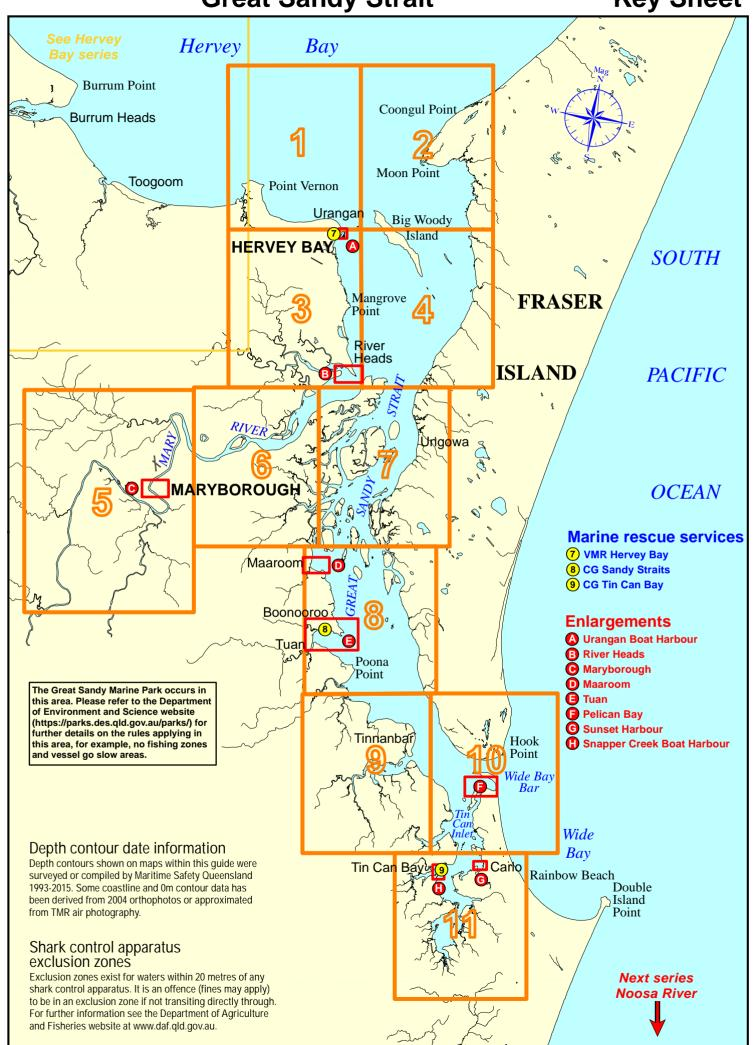
For commercial use terms and conditions

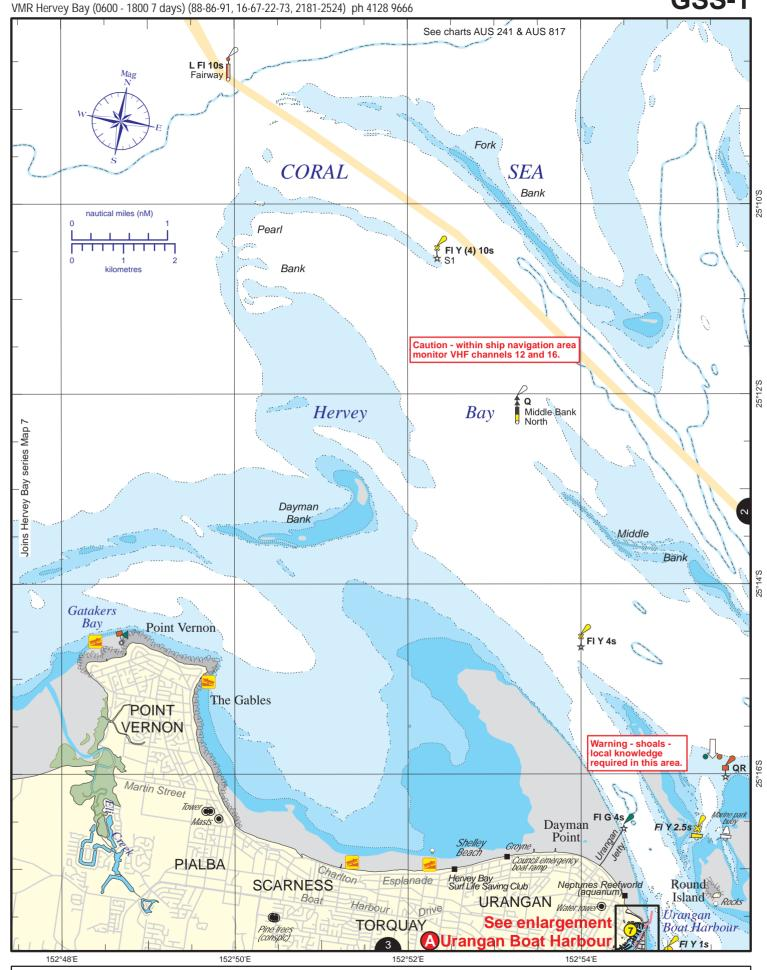
Please visit the Maritime Safety Queensland website at www.msq.qld.gov.au

'How to' use this guide

Use this Beacon to Beacon Guide with the 'How to' and legend booklet available from www.msq.qld.gov.au





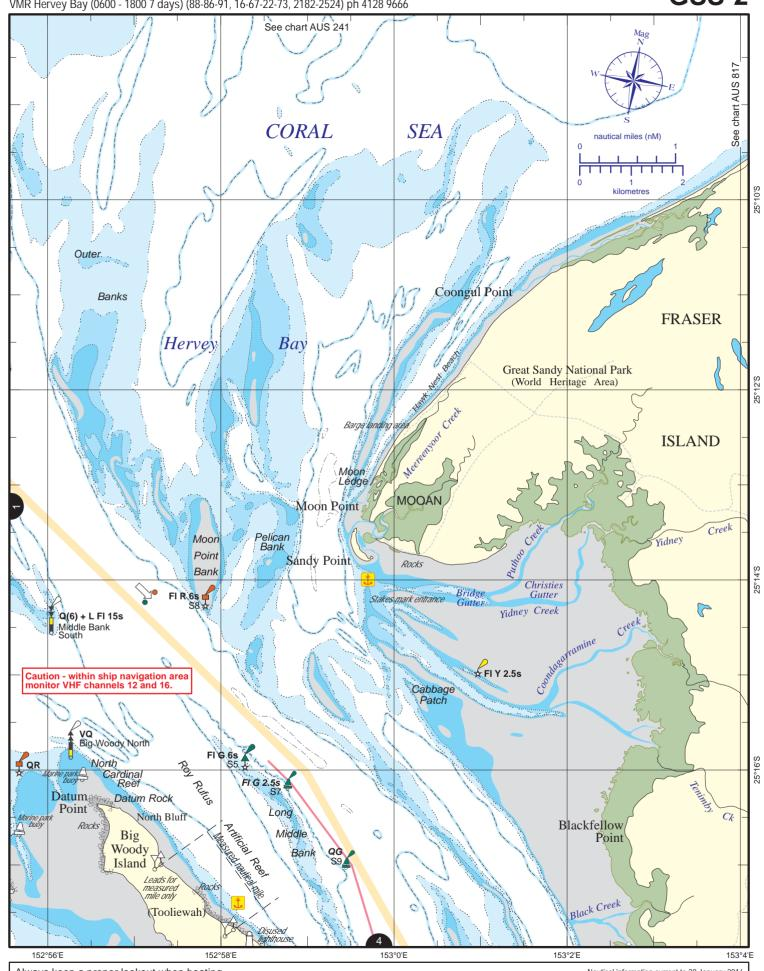


Nautical information current to 28 January 2016

Look up and live for power and cable crossings that may not be shown on these maps due to scale or recent construction.

CAUTION: depth contours have not been re-surveyed in most areas since the 2011 and 2013 floods. Exercise care when travelling outside suggested navigation tracks.



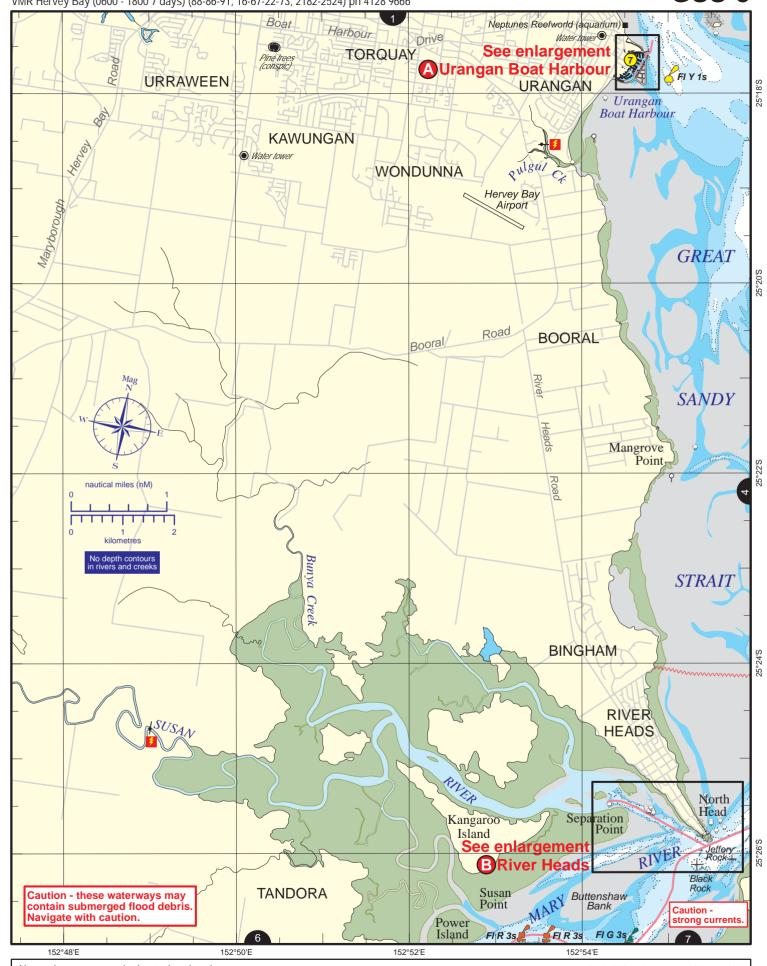


Nautical information current to 28 January 2016

Look up and live for power and cable crossings that may not be shown on these maps due to scale or recent construction.

CAUTION: depth contours have not been re-surveyed in most areas since the 2011 and 2013 floods. Exercise care when travelling outside suggested navigation tracks.





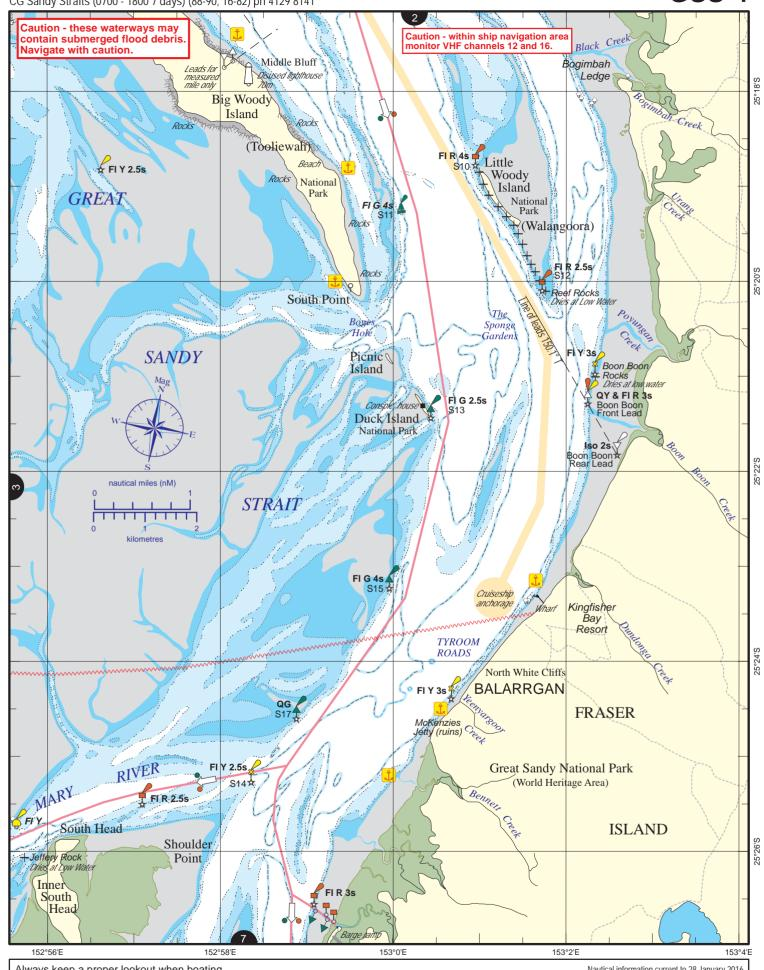
Nautical information current to 28 January 2016

Look up and live for power and cable crossings that may not be shown on these maps due to scale or recent construction.

CAUTION: depth contours have not been re-surveyed in most areas since the 2011 and 2013 floods. Exercise care when travelling outside suggested navigation tracks.

© Copyright The State of Queensland 2016 Queensland Department of Transport and Main Roads - Maritime Safety Queensland. To reproduce any map within this series, see terms and conditions at Maritime Safety Queensland's website (www.msq.qld.gov.au) Queensland Government

• (cc)_



Nautical information current to 28 January 2016

Look up and live for power and cable crossings that may not be shown on these maps due to scale or recent construction.

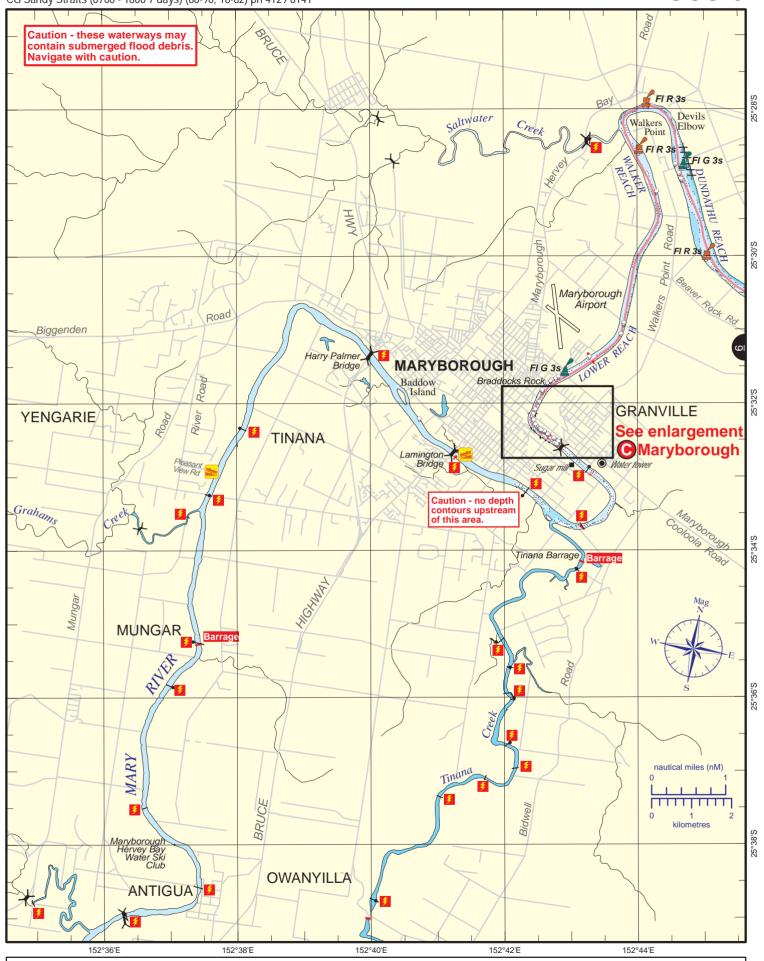
CAUTION: depth contours have not been re-surveyed in most areas since the 2011 and 2013 floods. Exercise care when travelling outside suggested navigation tracks.

© Copyright The State of Queensland 2016

Queensland Department of Transport and Main Roads - Maritime Safety Queensland.

To reproduce any map within this series, see terms and conditions at Maritime Safety Queensland's website (www.msq.qld.gov.au)





Nautical information current to 28 January 2016

Look up and live for power and cable crossings that may not be shown on these maps due to scale or recent construction.

CAUTION: depth contours have not been re-surveyed in most areas since the 2011 and 2013 floods. Exercise care when travelling outside suggested navigation tracks.

© Copyright The State of Queensland 2016 Queensland Department of Transport and Main Roads - Maritime Safety Queensland.

To reproduce any map within this series, see terms and conditions at Maritime Safety Queensland's website (www.msq.qld.gov.au)



• (cc)



Nautical information current to 28 January 2016

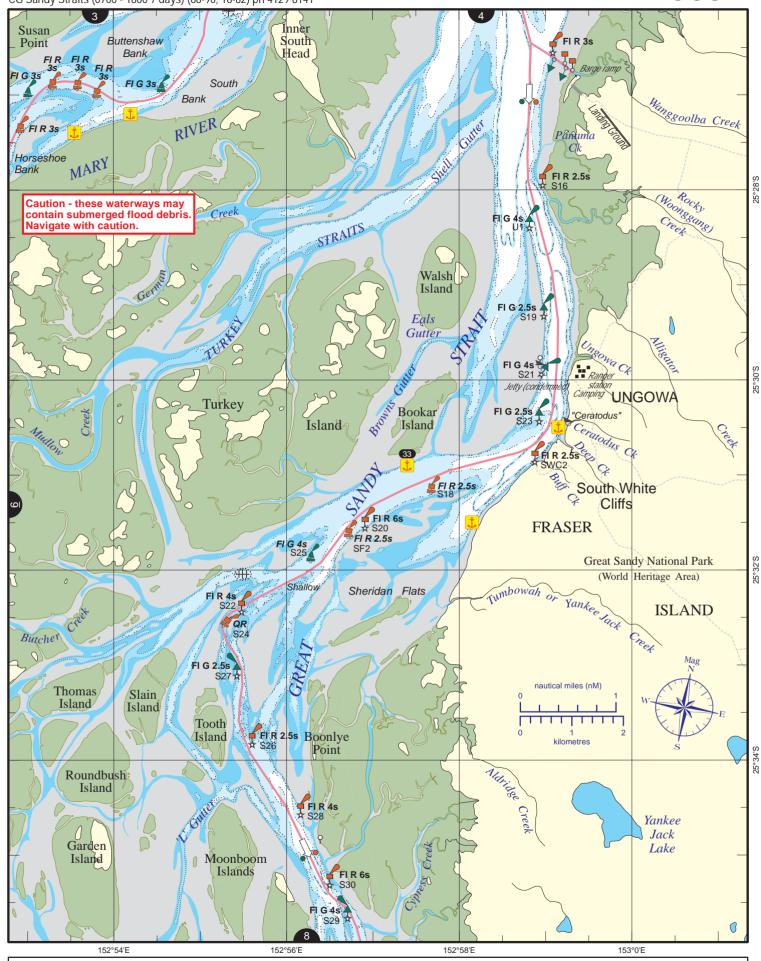
Look up and live for power and cable crossings that may not be shown on these maps due to scale or recent construction.

CAUTION: depth contours have not been re-surveyed in most areas since the 2011 and 2013 floods. Exercise care when travelling outside suggested navigation tracks.

© Copyright The State of Queensland 2016
Queensland Department of Transport and Main Roads - Maritime Safety Queensland.
To reproduce any map within this series, see terms and conditions at Maritime Safety Queensland's website (www.msq.qld.gov.au)



• (cc)



Nautical information current to 28 January 2016

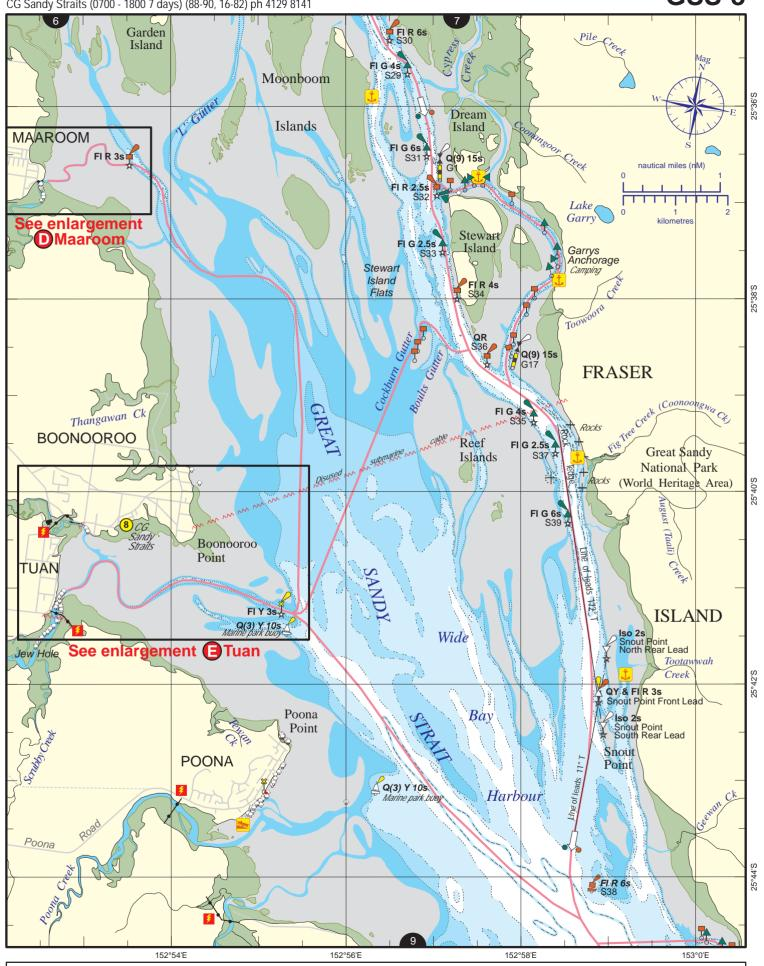
Look up and live for power and cable crossings that may not be shown on these maps due to scale or recent construction.

CAUTION: depth contours have not been re-surveyed in most areas since the 2011 and 2013 floods. Exercise care when travelling outside suggested navigation tracks.

© Copyright The State of Queensland 2016 Queensland Department of Transport and Main Roads - Maritime Safety Queensland.

To reproduce any map within this series, see terms and conditions at Maritime Safety Queensland's website (www.msq.qld.gov.au)



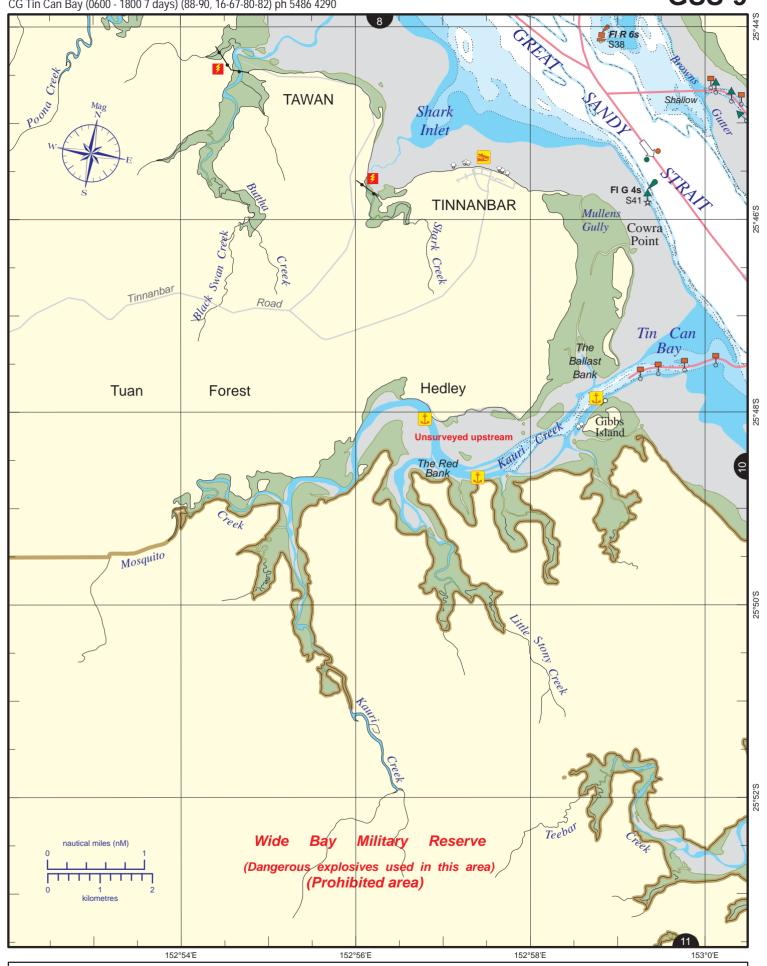


Nautical information current to 28 January 2016

Look up and live for power and cable crossings that may not be shown on these maps due to scale or recent construction.

CAUTION: depth contours have not been re-surveyed in most areas since the 2011 and 2013 floods. Exercise care when travelling outside suggested navigation tracks.



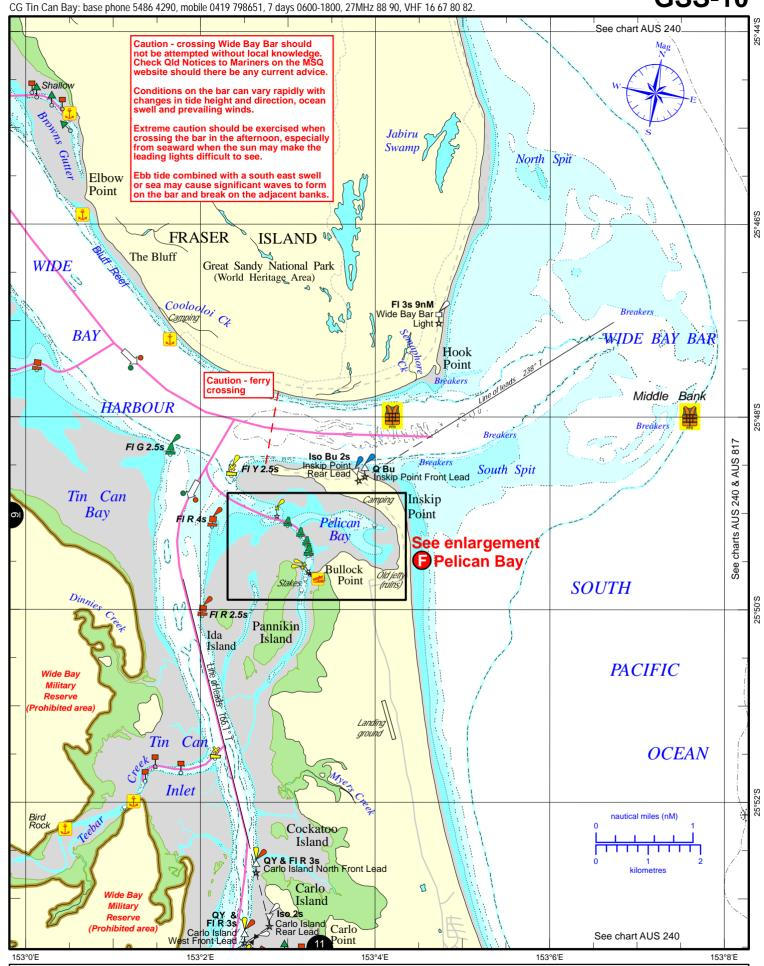


Nautical information current to 28 January 2016

Look up and live for power and cable crossings that may not be shown on these maps due to scale or recent construction.

CAUTION: depth contours have not been re-surveyed in most areas since the 2011 and 2013 floods. Exercise care when travelling outside suggested navigation tracks.





Nautical information current to 2 September 2021

Look up and live for power and cable crossings that may not be shown on these maps due to scale or recent construction. For depth contour date information, refer to the Key Sheet for this guide. Note that depths may change following floods.

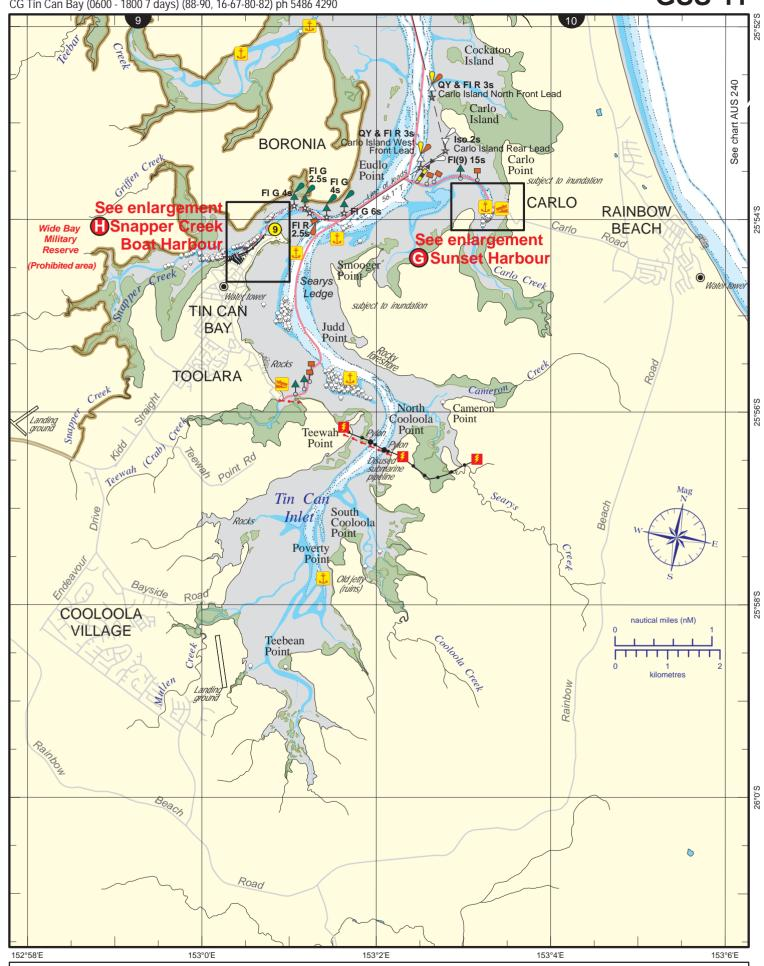
Exercise care when travelling outside suggested navigation tracks.

© Copyright The State of Queensland 2021

Queensland Department of Transport and Main Roads - Maritime Safety Queensland.

To reproduce any map within this series, see terms and conditions at Maritime Safety Queensland's website (www.msq.qld.gov.au)

Queensland Government



Nautical information current to 28 January 2016

Look up and live for power and cable crossings that may not be shown on these maps due to scale or recent construction.

CAUTION: depth contours have not been re-surveyed in most areas since the 2011 and 2013 floods. Exercise care when travelling outside suggested navigation tracks.

© Copyright The State of Queensland 2016
Queensland Department of Transport and Main Roads - Maritime Safety Queensland.
To reproduce any map within this series, see terms and conditions at Maritime Safety Queensland's website (www.msq.qld.gov.au)



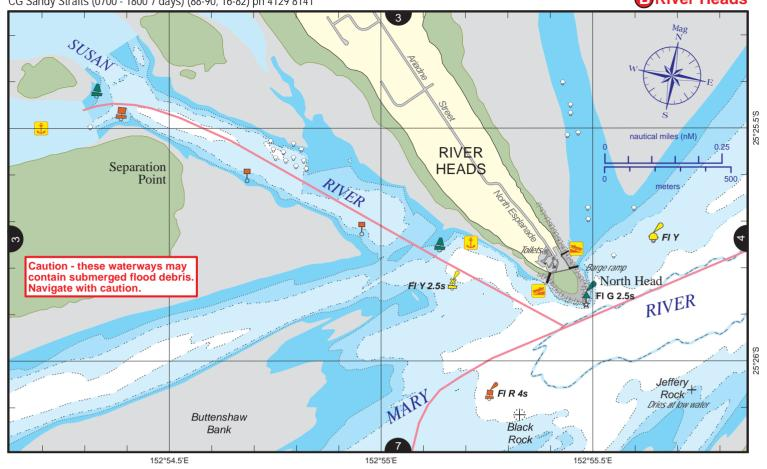
A Urangan Boat Harbour VMR Hervey Bay (0600 - 1800 7 days) (88-86-91, 16-67-22-73, 2182-2524) ph 4128 9666 nautical miles (nM) 100 metres **URANGAN** 25°17.5'S No anchoring within boat harbour. Queensland Boating/and Fisheries Patrol Apartment blocks Log Labour Line (Conspic) Mantra Hervey Ba Park 25°17.6'S Charrie FI R 2.5s Caution - entrance channel may shoal between dredging Car park Maritime Safety Queensland Marine Operations Base Great Sandy Strait Marina Caravan park **GREAT** SANDY Car and boat Harboui **STRAIT** Dredge spoil dumpina area Fisherman Wharf Fishermans Wharl Securi gate 152°54.6'E 152°54.7'E 152°54.8'E Always keep a proper lookout when boating. Nautical information current to 28 January 2016

Look up and live for power and cable crossings that may not be shown on these maps due to scale or recent construction.

CAUTION: depth contours have not been re-surveyed in most areas since the 2011 and 2013 floods. Exercise care when travelling outside suggested navigation tracks.

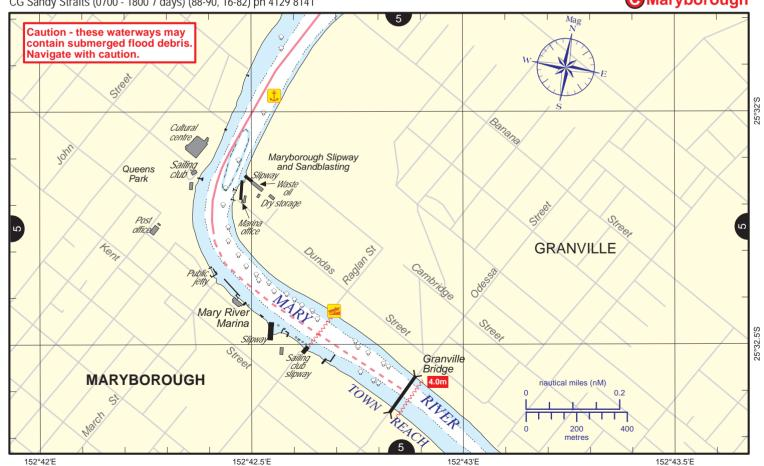






VMR Hervey Bay (0600 - 1800 7 days) (88-86-91, 16-67-22-73, 2182-2524) ph 4128 9666 CG Sandy Straits (0700 - 1800 7 days) (88-90, 16-82) ph 4129 8141

Maryborough



Always keep a proper lookout when boating.

Nautical information current to 28 January 2016

Look up and live for power and cable crossings that may not be shown on these maps due to scale or recent construction.

CAUTION: depth contours have not been re-surveyed in most areas since the 2011 and 2013 floods. Exercise care when travelling outside suggested navigation tracks.

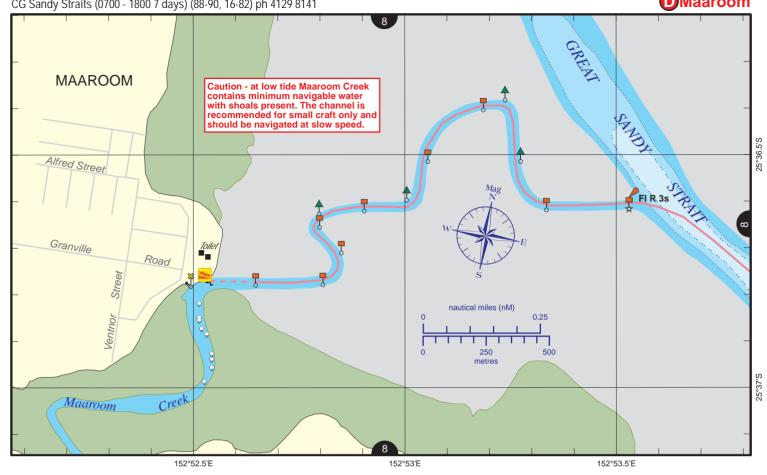
© Copyright The State of Queensland 2016

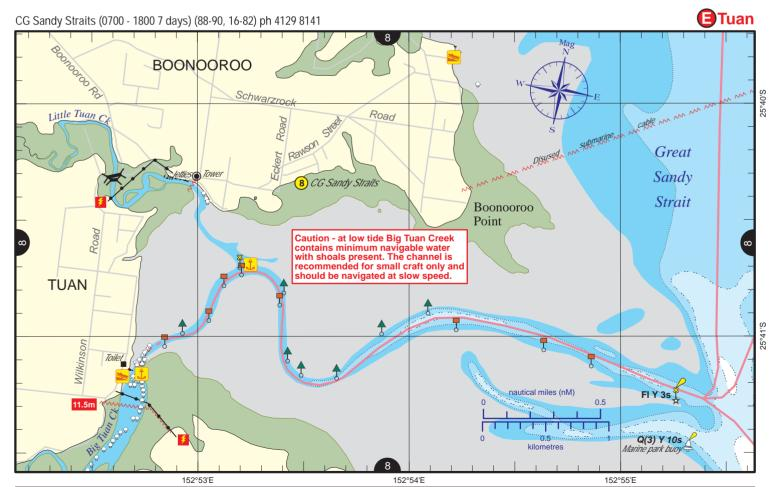
Queensland Department of Transport and Main Roads - Maritime Safety Queensland.

To reproduce any map within this series, see terms and conditions at Maritime Safety Queensland's website (www.msq.qld.gov.au)









Nautical information current to 28 January 2016

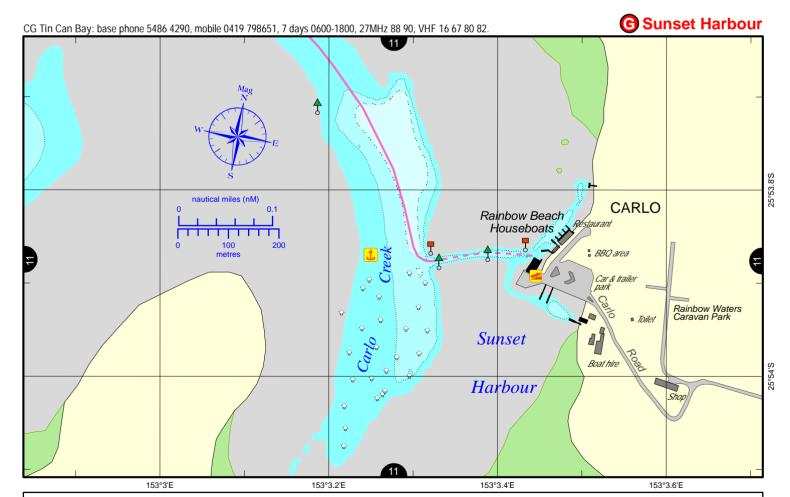
Look up and live for power and cable crossings that may not be shown on these maps due to scale or recent construction.

CAUTION: depth contours have not been re-surveyed in most areas since the 2011 and 2013 floods. Exercise care when travelling outside suggested navigation tracks.

© Copyright The State of Queensland 2016
Queensland Department of Transport and Main Roads - Maritime Safety Queensland.
To reproduce any map within this series, see terms and conditions at Maritime Safety Queensland's website (www.msq.qld.gov.au)



Pelican Bay CG Tin Can Bay: base phone 5486 4290, mobile 0419 798651, 7 days 0600-1800, 27MHz 88 90, VHF 16 67 80 82. Campino Pelican Bay Bullock Point Road FIY4s Bullock (ruins) Road Point Stakes Point Inskip Pannikin Island 153°2.5'E 153°3'E 153°3.5'E 153°4'E



Always keep a proper lookout when boating.

Nautical information current to 2 September 2021

Look up and live for power and cable crossings that may not be shown on these maps due to scale or recent construction. For depth contour date information, refer to the Key Sheet for this guide. Note that depths may change following floods.

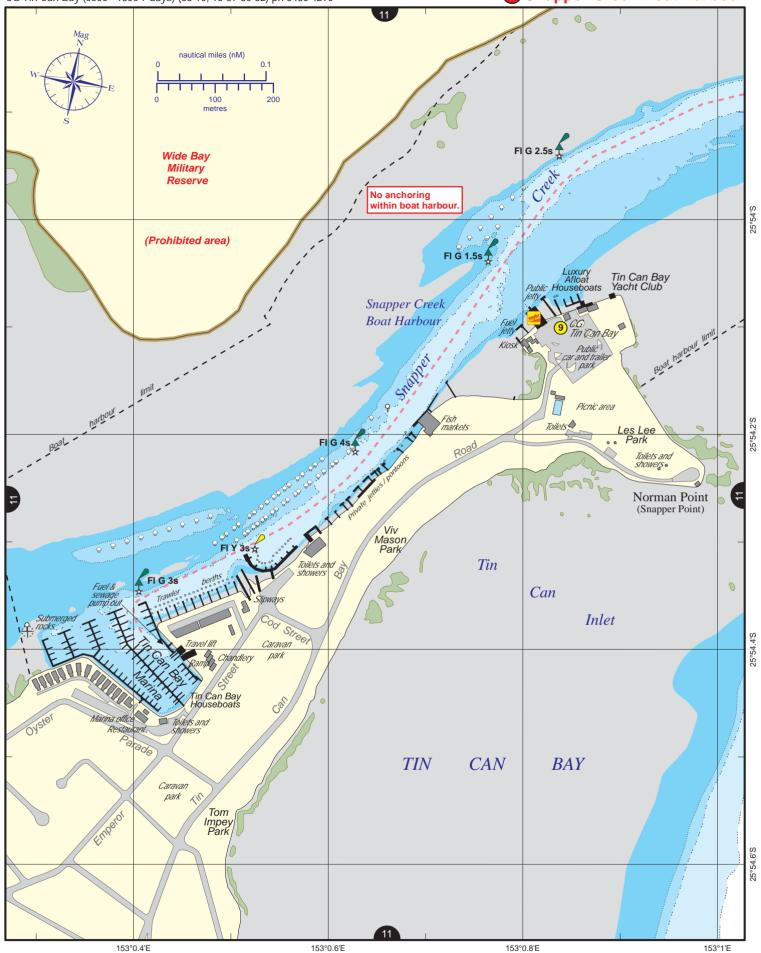
Exercise care when travelling outside suggested navigation tracks.

© Copyright The State of Queensland 2021
Queensland Department of Transport and Main Roads - Maritime Safety Queensland.
To reproduce any map within this series, see terms and conditions at Maritime Safety Queensland's website (www.msq.qld.gov.au)



①





Nautical information current to 28 January 2016

Look up and live for power and cable crossings that may not be shown on these maps due to scale or recent construction.

CAUTION: depth contours have not been re-surveyed in most areas since the 2011 and 2013 floods. Exercise care when travelling outside suggested navigation tracks.

