



Beacon to Beacon Guide

Sunshine Coast

Published by

Maritime Safety Queensland

© Copyright The State of Queensland (Department of Transport and Main Roads) 2021



To view a copy of this licence, visit https://creativecommons.org/licenses/by/4.o/

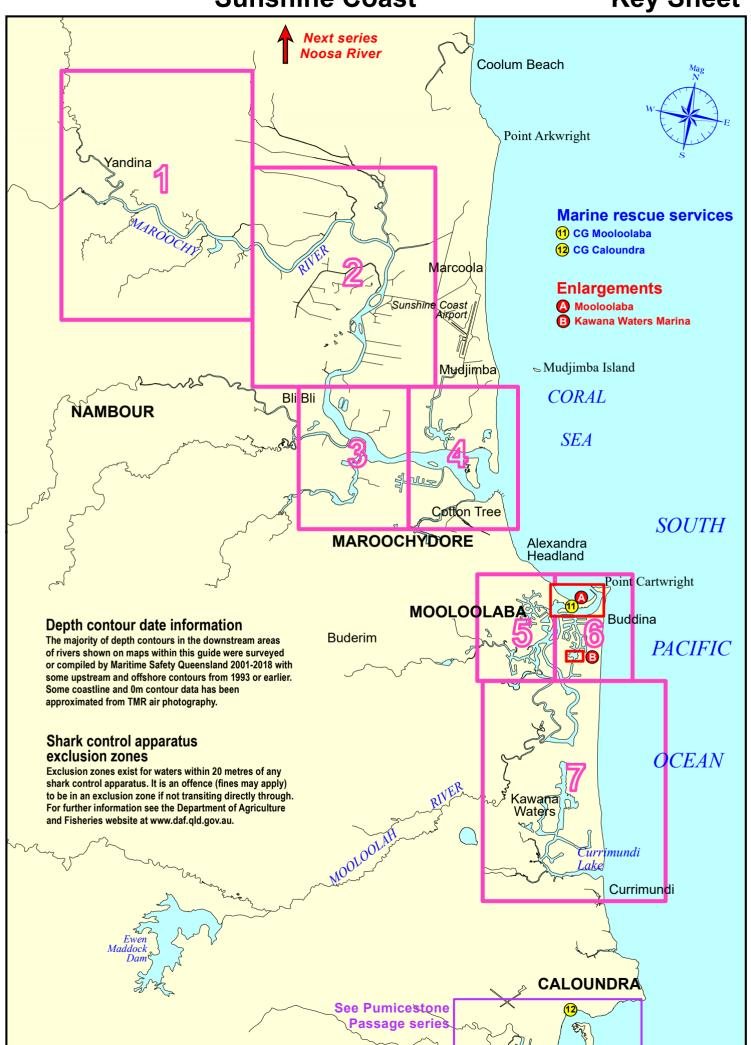
For commercial use terms and conditions

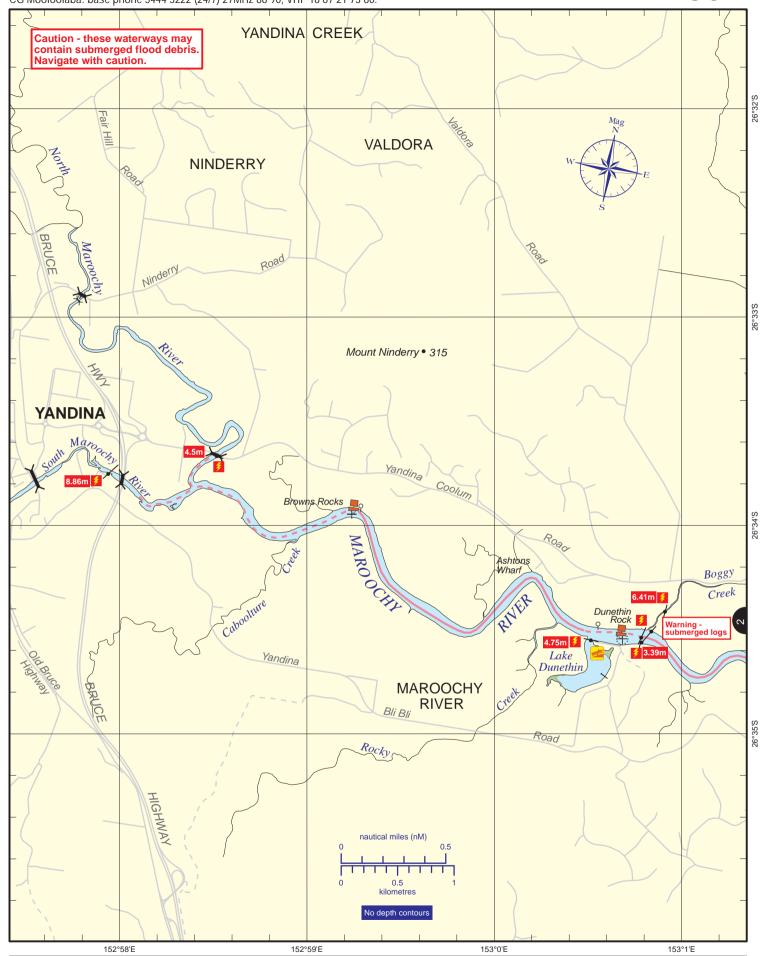
Please visit the Maritime Safety Queensland website at www.msq.qld.gov.au

'How to' use this guide

Use this Beacon to Beacon Guide with the 'How to' and legend booklet available from www.msq.qld.gov.au







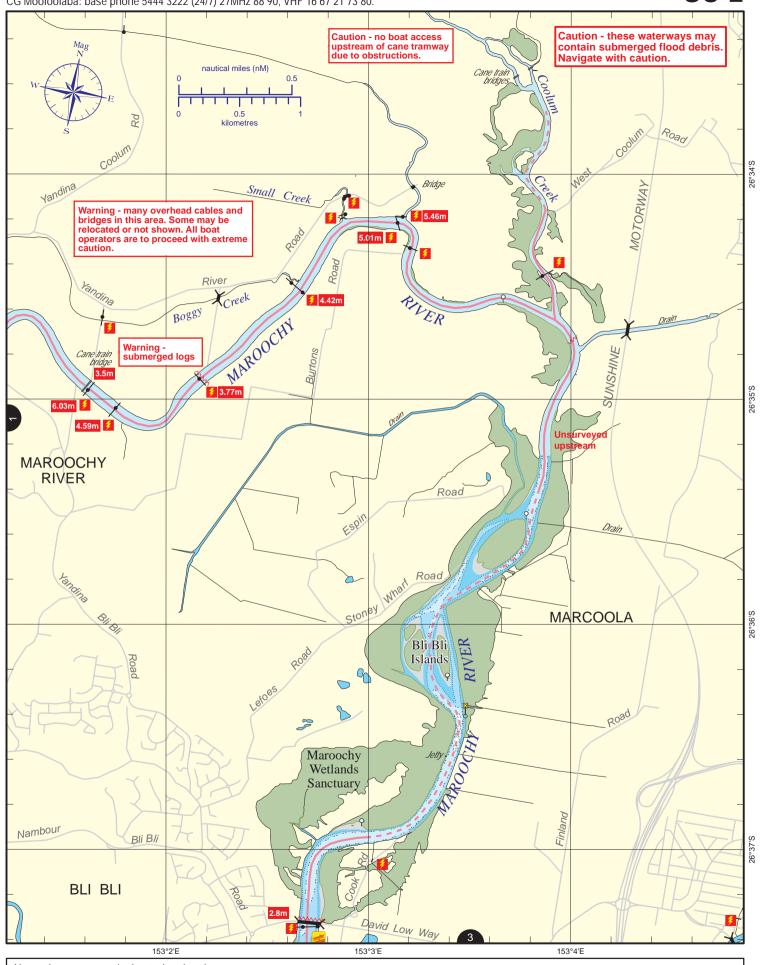
Nautical information current to 9 April 2018.

Look up and live for power and cable crossings that may not be shown on these maps due to scale or recent construction.

CAUTION: depth contours have not been re-surveyed in most areas since the 2011 and 2013 floods. Exercise care when travelling outside suggested navigation tracks.

© Copyright The State of Queensland 2018
Queensland Department of Transport and Main Roads - Maritime Safety Queensland.
To reproduce any map within this series, see terms and conditions at Maritime Safety Queensland's website (www.msq.qld.gov.au)





Nautical information current to 9 April 2018.

Look up and live for power and cable crossings that may not be shown on these maps due to scale or recent construction.

CAUTION: depth contours have not been re-surveyed in most areas since the 2011 and 2013 floods. Exercise care when travelling outside suggested navigation tracks.

© Copyright The State of Queensland 2018 Queensland Department of Transport and Main Roads - Maritime Safety Queensland.

To reproduce any map within this series, see terms and conditions at Maritime Safety Queensland's website (www.msq.qld.gov.au)





Nautical information current to 9 April 2018.

Look up and live for power and cable crossings that may not be shown on these maps due to scale or recent construction.

CAUTION: depth contours have not been re-surveyed in most areas since the 2011 and 2013 floods. Exercise care when travelling outside suggested navigation tracks.

© Copyright The State of Queensland 2018 Queensland Department of Transport and Main Roads - Maritime Safety Queensland.

To reproduce any map within this series, see terms and conditions at Maritime Safety Queensland's website (www.msq.qld.gov.au)





Nautical information current to 10 October 2019

Look up and live for power and cable crossings that may not be shown on these maps due to scale or recent construction.

CAUTION: depth contours have not been re-surveyed in most areas since the 2011 and 2013 floods. Exercise care when travelling outside suggested navigation tracks.

© Copyright The State of Queensland 2019 Queensland Department of Transport and Main Roads - Maritime Safety Queensland.

To reproduce any map within this series, see terms and conditions at Maritime Safety Queensland's website (www.msq.qld.gov.au)



•

CG Mooloolaba: base phone 5444 3222 (24/7) 27MHz 88 90, VHF 16 67 21 73 80.

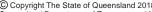


Always keep a proper lookout when boating.

Nautical information current to 9 April 2018

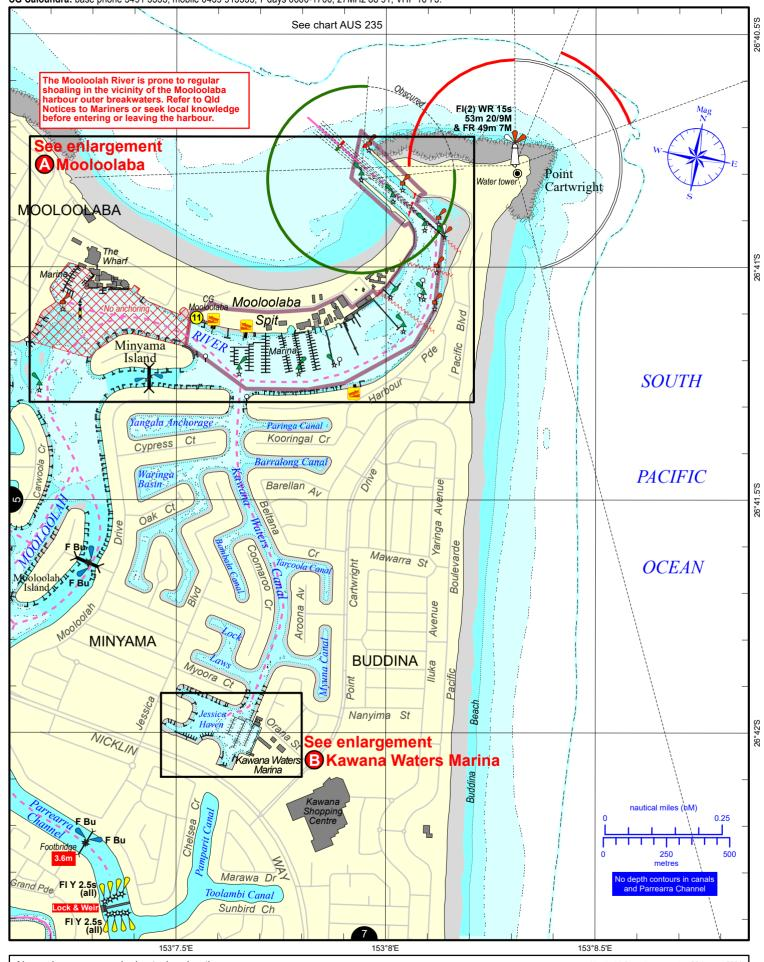
Look up and live for power and cable crossings that may not be shown on these maps due to scale or recent construction.

CAUTION: depth contours have not been re-surveyed in most areas since the 2011 and 2013 floods. Exercise care when travelling outside suggested navigation tracks.



© Copyright The State of Queensland 2018
Queensland Department of Transport and Main Roads - Maritime Safety Queensland.
To reproduce any map within this series, see terms and conditions at Maritime Safety Queensland's website (www.msq.qld.gov.au)





Nautical information current to 30 August 2021

Look up and live for power and cable crossings that may not be shown on these maps due to scale or recent construction.

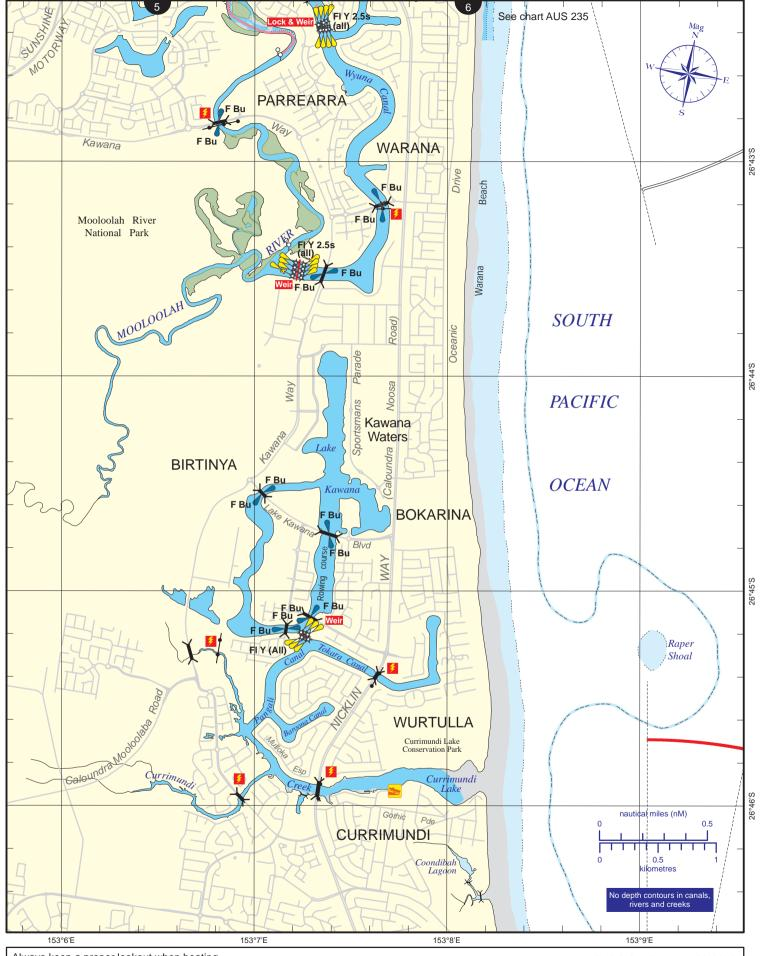
For depth contour date information, refer to the Key Sheet for this guide. Note that depths may change following floods.

Exercise care when travelling outside suggested navigation tracks.

© Copyright The State of Queensland 2021
Queensland Department of Transport and Main Roads - Maritime Safety Queensland.
To reproduce any map within this series, see terms and conditions at Maritime Safety Queensland's website (www.msq.qld.gov.au)



①



Look up and live for power and cable crossings that may not be shown on these maps due to scale or recent construction.

CAUTION: depth contours have not been re-surveyed in most areas since the 2011 and 2013 floods. Exercise care when travelling outside suggested navigation tracks.

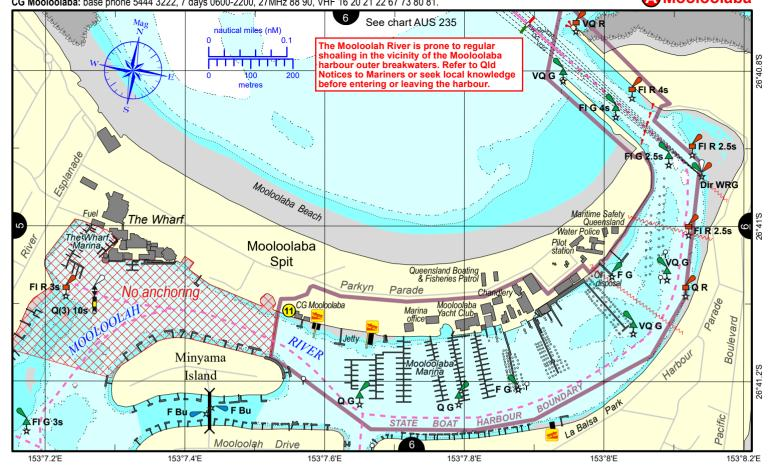
© Copyright The State of Queensland 2018 Queensland Department of Transport and Main Roads - Maritime Safety Queensland.

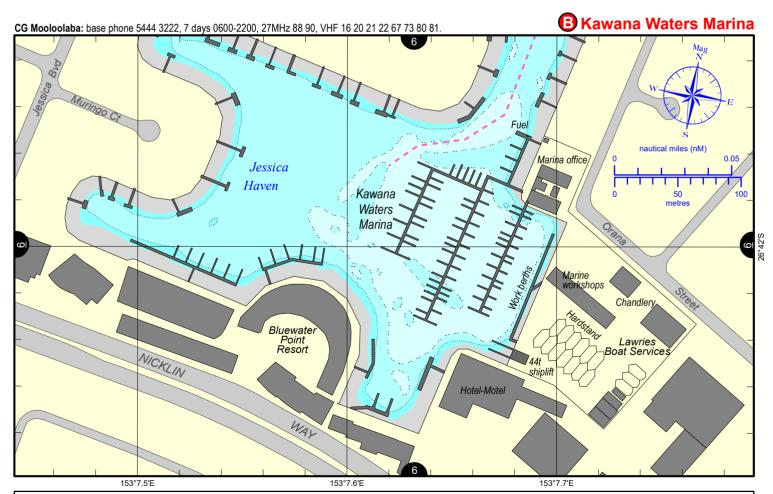
To reproduce any map within this series, see terms and conditions at Maritime Safety Queensland's website (www.msq.qld.gov.au)

Nautical information current to 9 April 2018.









Nautical information current to 30 August 2021

Look up and live for power and cable crossings that may not be shown on these maps due to scale or recent construction.

For depth contour date information, refer to the Key Sheet for this guide. Note that depths may change following floods.

Exercise care when travelling outside suggested navigation tracks.

© Copyright The State of Queensland 2021
Queensland Department of Transport and Main Roads - Maritime Safety Queensland.
To reproduce any map within this series, see terms and conditions at Maritime Safety Queensland's website (www.msq.qld.gov.au)



① (00)