

# **Beacon to Beacon Guide**

## Pumicestone Passage

### **Published by**

Maritime Safety Queensland

© Copyright The State of Queensland (Department of Transport and Main Roads) 2023



To view a copy of this licence, visit https://creativecommons.org/licenses/by/4.o/

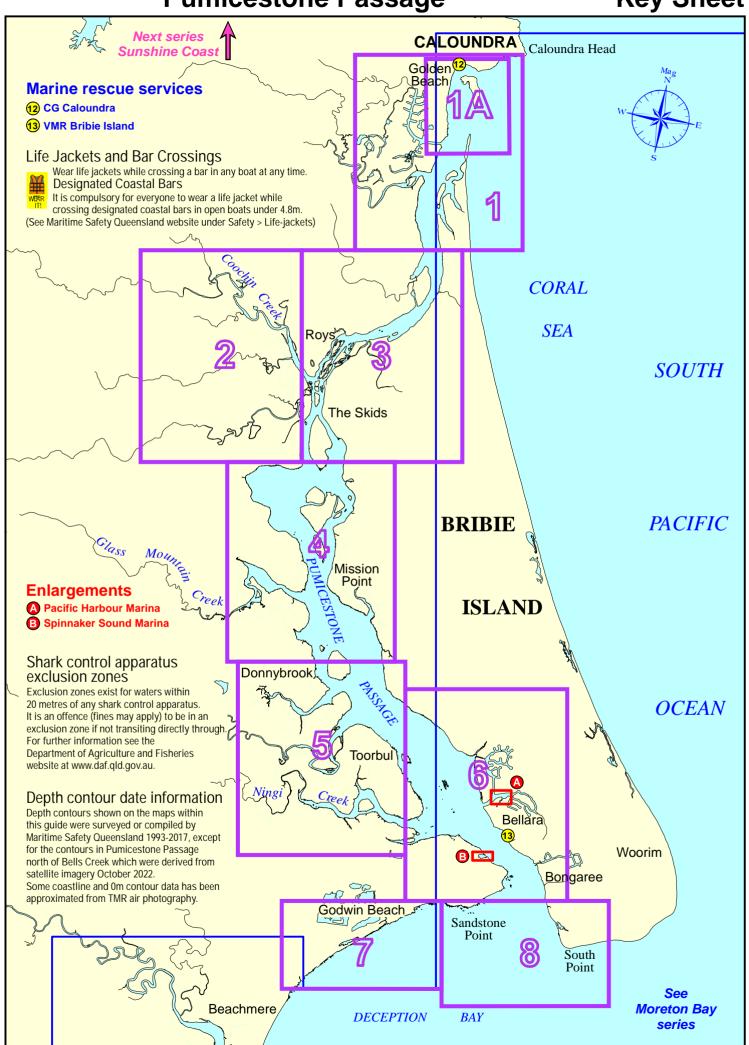
#### For commercial use terms and conditions

Please visit the Maritime Safety Queensland website at www.msq.qld.gov.au

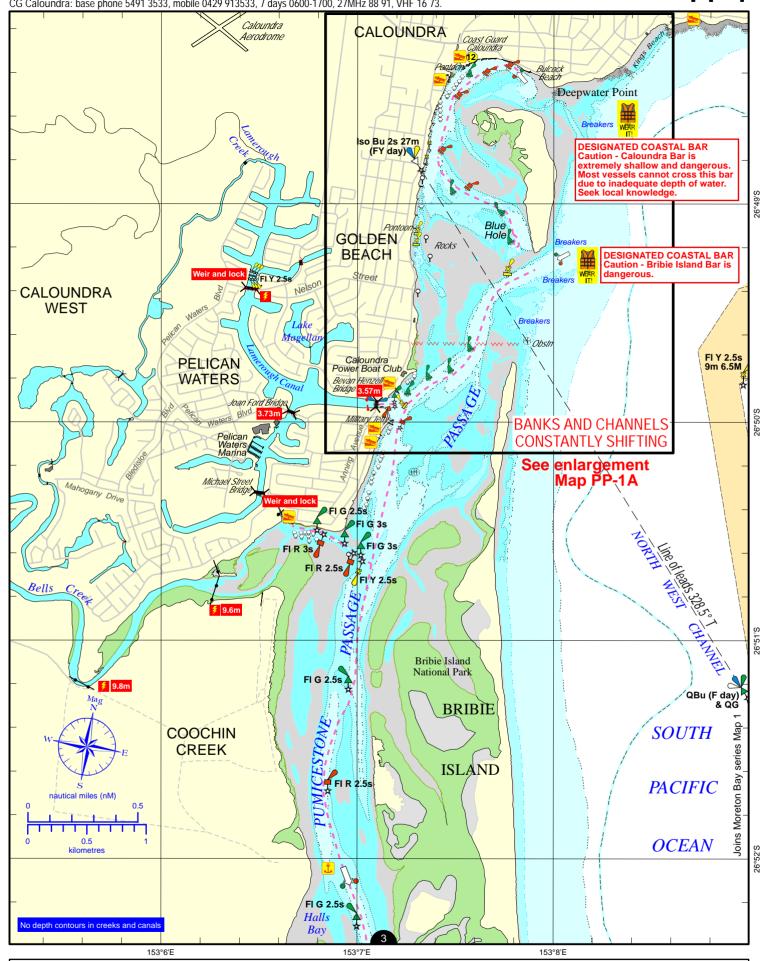
### 'How to' use this guide

Use this Beacon to Beacon Guide with the 'How to' and legend booklet available from www.msq.qld.gov.au





CG Caloundra: base phone 5491 3533, mobile 0429 913533, 7 days 0600-1700, 27MHz 88 91, VHF 16 73.



Always keep a proper lookout when boating. Exercise care at all times.

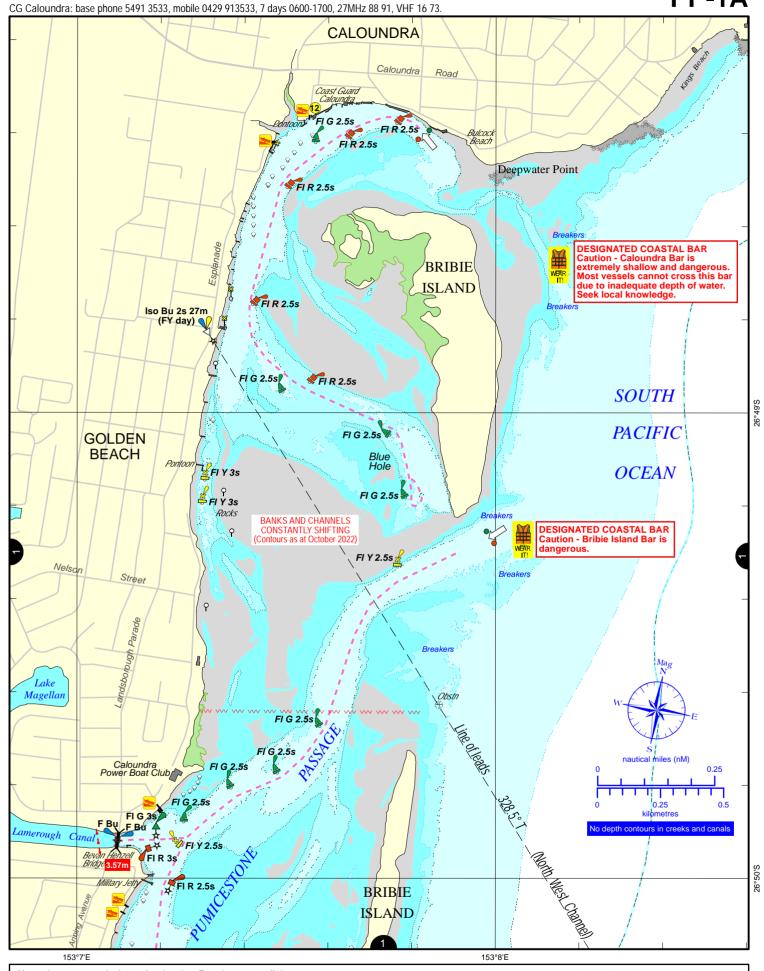
Look up and live for power and cable crossings that may not be shown on these maps due to scale or recent construction.

For depth contour date information, refer to the Key Sheet for this guide. Note that depths may change following floods. Exercise care when travelling outside suggested navigation tracks.

© Copyright The State of Queensland 2023
Queensland Department of Transport and Main Roads - Maritime Safety Queensland.
To reproduce any map within this series, see terms and conditions at Maritime Safety Queensland's website (<a href="www.msq.qld.gov.au">www.msq.qld.gov.au</a>)

Nautical information current to 22 November 2023





Look up and live for power and cable crossings that may not be shown on these maps due to scale or recent construction.

For depth contour date information, refer to the Key Sheet for this guide. Note that depths may change following floods. Exercise care when travelling outside suggested navigation tracks.

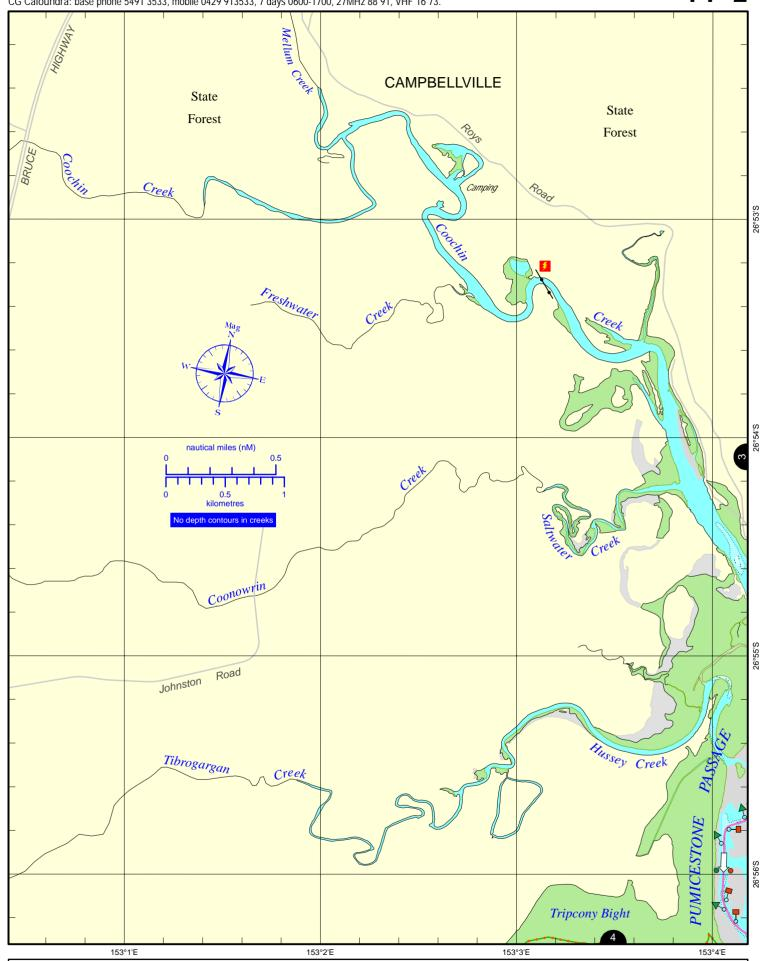
© Copyright The State of Queensland 2023

Queensland Department of Transport and Main Roads - Maritime Safety Queensland.

To reproduce any map within this series, see terms and conditions at Maritime Safety Queensland's website (<a href="www.msq.qld.gov.au">www.msq.qld.gov.au</a>)

Nautical information current to 22 November 2023





Look up and live for power and cable crossings that may not be shown on these maps due to scale or recent construction.

For depth contour date information, refer to the Key Sheet for this guide. Note that depths may change following floods. Exercise care when travelling outside suggested navigation tracks.

© Copyright The State of Queensland 2022
Queensland Department of Transport and Main Roads - Maritime Safety Queensland.
To reproduce any map within this series, see terms and conditions at Maritime Safety Queensland's website (<a href="https://www.msq.qld.gov.au">www.msq.qld.gov.au</a>)





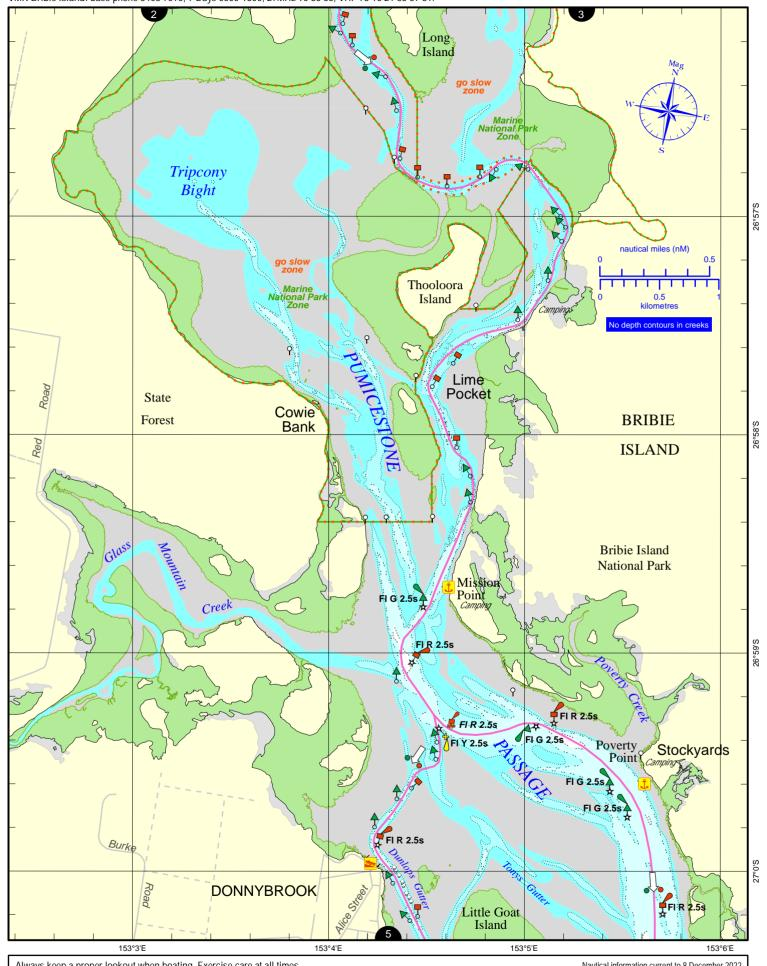
Look up and live for power and cable crossings that may not be shown on these maps due to scale or recent construction.

For depth contour date information, refer to the Key Sheet for this guide. Note that depths may change following floods. Exercise care when travelling outside suggested navigation tracks.

© Copyright The State of Queensland 2022
Queensland Department of Transport and Main Roads - Maritime Safety Queensland.
To reproduce any map within this series, see terms and conditions at Maritime Safety Queensland's website (<a href="www.msq.qld.gov.au">www.msq.qld.gov.au</a>)

Nautical information current to 19 January 2023



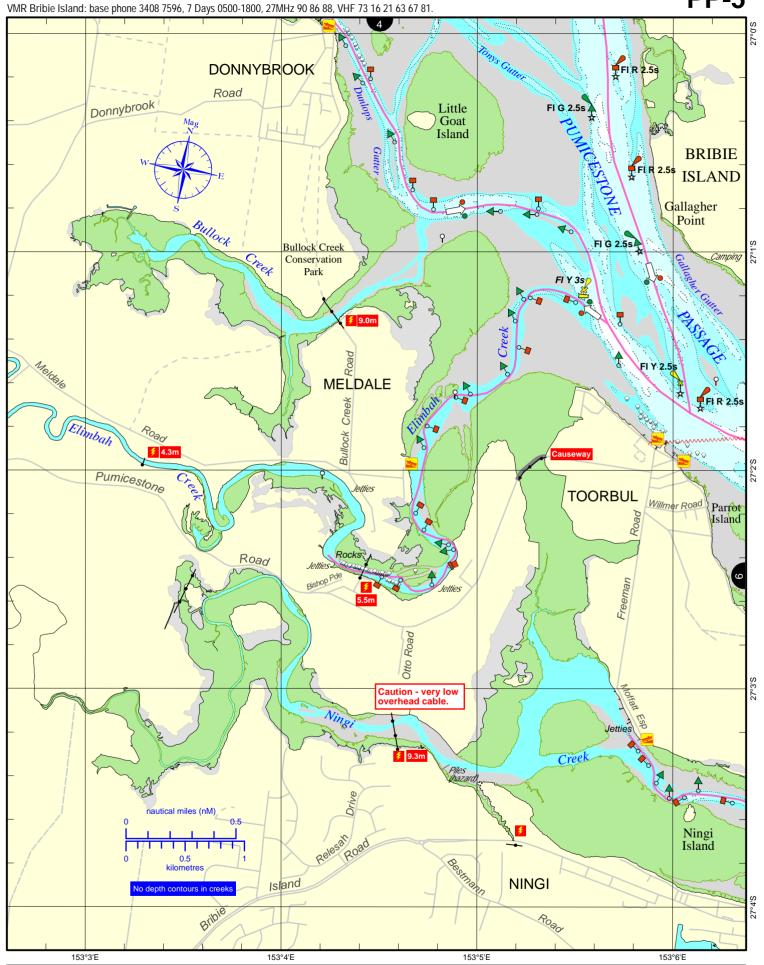


Look up and live for power and cable crossings that may not be shown on these maps due to scale or recent construction.

For depth contour date information, refer to the Key Sheet for this guide. Note that depths may change following floods. Exercise care when travelling outside suggested navigation tracks.

© Copyright The State of Queensland 2022
Queensland Department of Transport and Main Roads - Maritime Safety Queensland.
To reproduce any map within this series, see terms and conditions at Maritime Safety Queensland's website (<a href="www.msq.qld.gov.au">www.msq.qld.gov.au</a>)



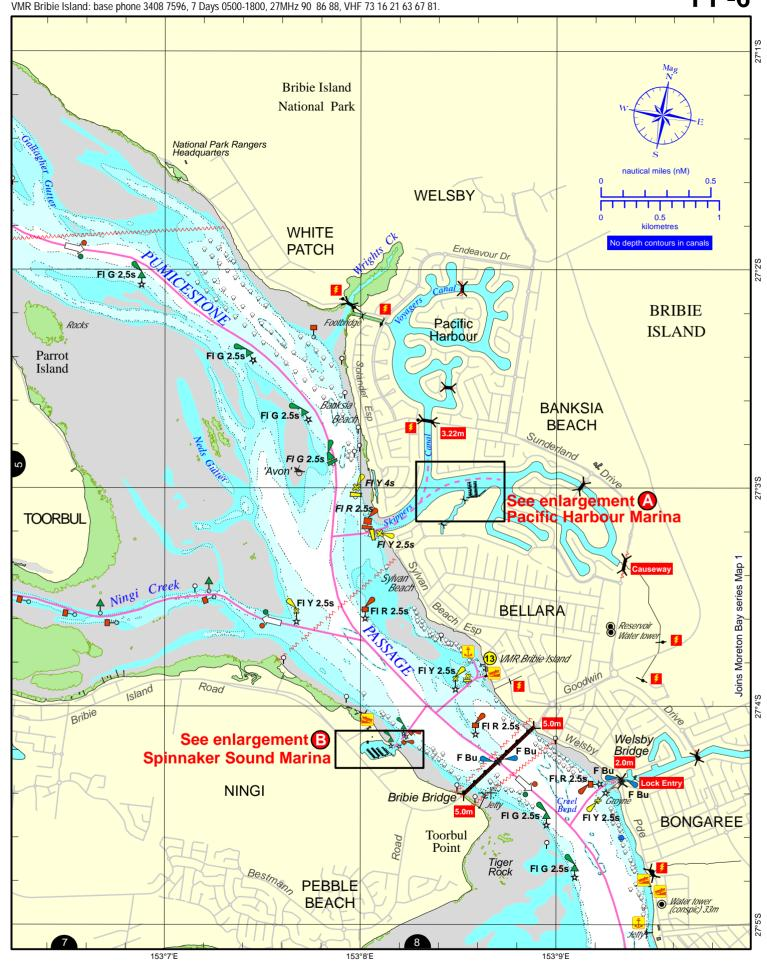


Look up and live for power and cable crossings that may not be shown on these maps due to scale or recent construction.

For depth contour date information, refer to the Key Sheet for this guide. Note that depths may change following floods. Exercise care when travelling outside suggested navigation tracks.

© Copyright The State of Queensland 2022
Queensland Department of Transport and Main Roads - Maritime Safety Queensland.
To reproduce any map within this series, see terms and conditions at Maritime Safety Queensland's website (<a href="www.msq.qld.gov.au">www.msq.qld.gov.au</a>)





Look up and live for power and cable crossings that may not be shown on these maps due to scale or recent construction.

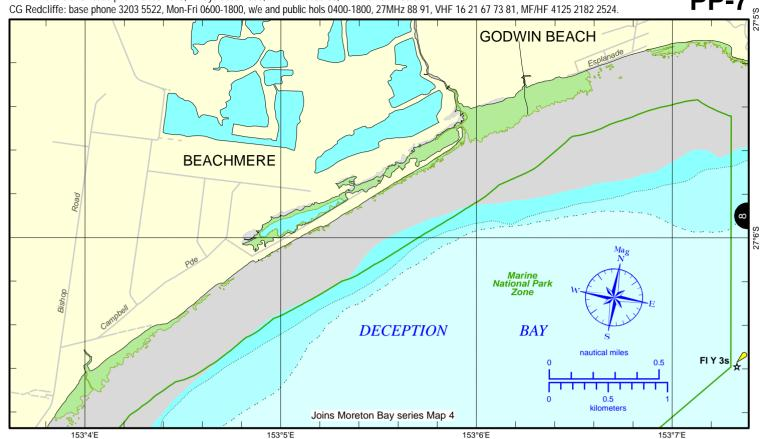
For depth contour date information, refer to the Key Sheet for this guide. Note that depths may change following floods. Exercise care when travelling outside suggested navigation tracks.

© Copyright The State of Queensland 2022
Queensland Department of Transport and Main Roads - Maritime Safety Queensland.
To reproduce any map within this series, see terms and conditions at Maritime Safety Queensland's website (<a href="www.msq.qld.gov.au">www.msq.qld.gov.au</a>)

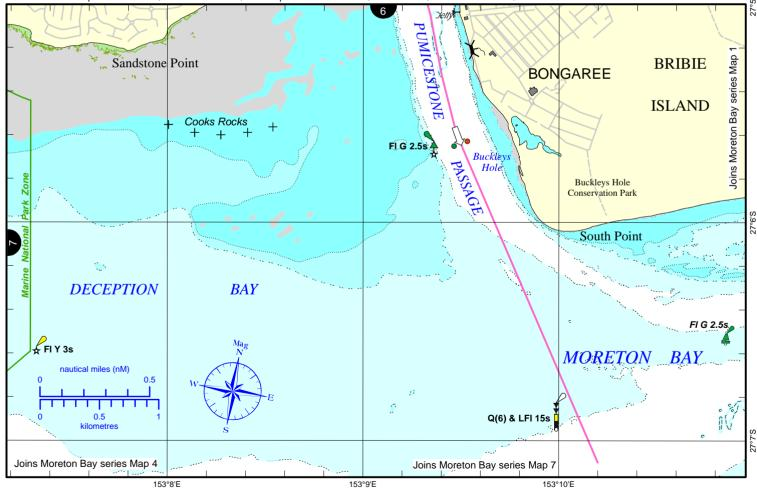




**PP-8** 



VMR Bribie Island: base phone 3408 7596, 7 Days 0500-1800, 27MHz 90 86 88, VHF 73 16 21 63 67 81. CG Redcliffe: base phone 3203 5522, Mon-Fri 0600-1800, w/e and public hols 0400-1800, 27MHz 88 91, VHF 16 21 67 73 81, MF/HF 4125 2182 2524.



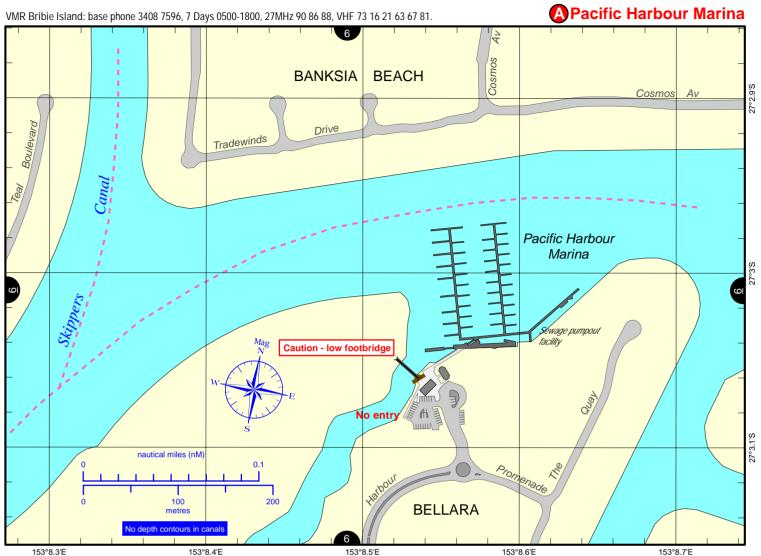
Always keep a proper lookout when boating. Exercise care at all times.

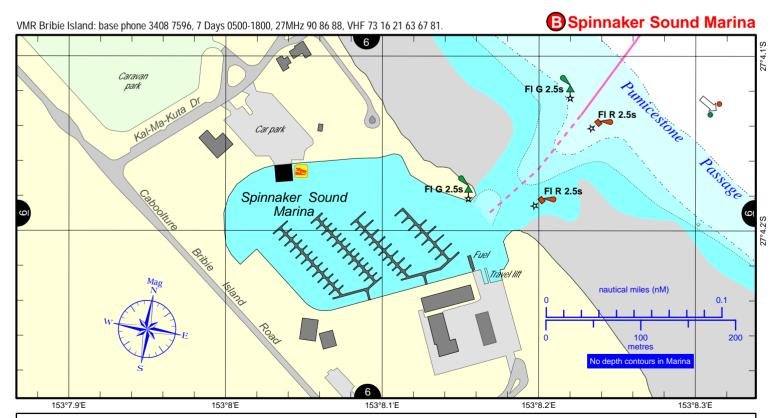
Look up and live for power and cable crossings that may not be shown on these maps due to scale or recent construction.

For depth contour date information, refer to the Key Sheet for this guide. Note that depths may change following floods. Exercise care when travelling outside suggested navigation tracks.

© Copyright The State of Queensland 2022
Queensland Department of Transport and Main Roads - Maritime Safety Queensland.
To reproduce any map within this series, see terms and conditions at Maritime Safety Queensland's website (<a href="www.msq.qld.gov.au">www.msq.qld.gov.au</a>)







Look up and live for power and cable crossings that may not be shown on these maps due to scale or recent construction.

For depth contour date information, refer to the Key Sheet for this guide. Note that depths may change following floods. Exercise care when travelling outside suggested navigation tracks.

© Copyright The State of Queensland 2022
Queensland Department of Transport and Main Roads - Maritime Safety Queensland.
To reproduce any map within this series, see terms and conditions at Maritime Safety Queensland's website (<a href="www.msq.qld.gov.au">www.msq.qld.gov.au</a>)



