Maritime Safety Queensland



Beacon to Beacon Guide

Noosa River

Published by

Maritime Safety Queensland

© Copyright The State of Queensland (Department of Transport and Main Roads) 2021



To view a copy of this licence, visit https://creativecommons.org/licenses/by/4.o/

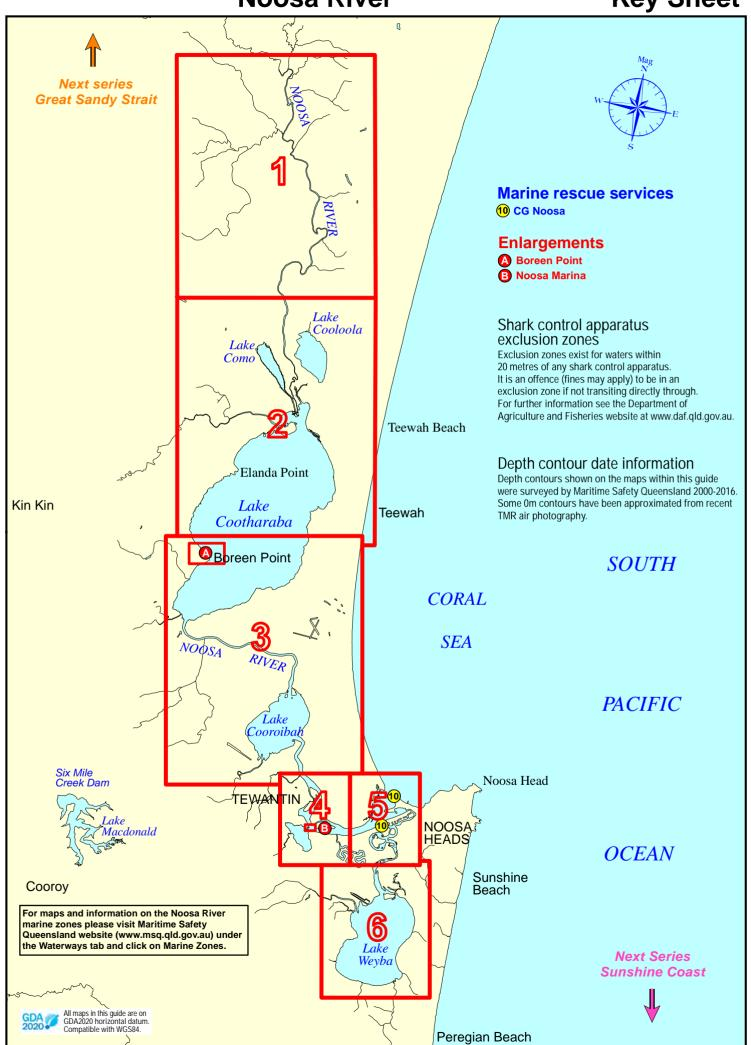
For commercial use terms and conditions

Please visit the Maritime Safety Queensland website at www.msq.qld.gov.au

'How to' use this guide

Use this Beacon to Beacon Guide with the 'How to' and legend booklet available from www.msq.qld.gov.au





CG Noosa: base phone 5474 3695, a/h emergency 5449 7670, 24 hrs 7 days, VHF 80 22 16. Caution - these waterways may contain submerged flood debris Head of navigable water Navigate with caution. Camp 15 nautical miles (nM) Womalah kilometres r Noosa Ri 26°6'S Camp 13 State Great Park Sandy National **∆**Camp 9 26°7'S Camp 8 Wandi Forest Waterhole Inset from map NR-2 The **Fiveways** 250 metres Fig Tree Point Camping Log Landing **Everglades** Camp 5 🕰 Camp 4 Note - no power craft allowed above camp site 3, electric outboards excepted Stake. Camp 3 No facilities available upstream of camp site 3. Sir Thomas Hiley Information Centre Kinaba Island UPPER 26°10'S Shoals Camp 1 Camp 2 Cooloola wilderness trail

Always keep a proper lookout when boating.

Unsurveyed upstream

Nautical information current to 18 January 2021

For more information, permits and bookings visit QPWS Great Sandy Information Centre (see Map 4 for location)

or https://recreation.npsr.qld.gov.au/booking-offices/.

Look up and live for power and cable crossings that may not be shown on these maps due to scale or recent construction.

153°2'E

For depth contour date information, refer to the Key Sheet for this guide. Note that depths may change following floods.

153°1'E

Exercise care when travelling outside suggested navigation tracks.

Shoaling of waters leading into Kinaba could result in depths of less than 0.5 metres at LAT. Exercise extreme caution when navigating into Kinaba.

Landing ground

© Copyright The State of Queensland 2021
Queensland Department of Transport and Main Roads - Maritime Safety Queensland.
To reproduce any map within this series, see terms and conditions at Maritime Safety Queensland's website (www.msq.qld.gov.au)



•

Cooloola

Sandpatch

153°4'E

CG Noosa: base phone 5474 3695, a/h emergency 5449 7670, 24 hrs 7 days, VHF 80 22 16. Cooloola Caution - these waterways may Sandpatch 26°11'S Landing ground contain submerged flood debris Navigate with caution. Landings and jetties Harrys Camp and day use area Camping C Track Great Sandy Lake Lake Cooloola ComoNational (fresh) Park Harry's Hut Warning - Submerged ironwork Caution - keep a lookout at all times for submerged or floating logs. 26°13'S No landing zone between Fig Tree Point and Harrys Camp. See inset on map NR-1 Fig Tree Point Shallov Great Sandy Sir Thomas Hiley Information Centre Kin Shallow 26°14'S (Kinaba) Kinaba Island Water levels in Lake Cootharaba and shoaling in Shark Bay leading into Kinaba could result in depths of less than 0.5 metres at LAT. Exercise extreme caution when navigating the northern part of Lake Cootharaba and Shark Bay into Kinaba. National Shark Bay Teewah Park Coloured Elanda Point Sands 26°15'S Rocks Camping area (private) Cootharaba Lake Seawah (salt) Hill • Teewah Landing Lake Flat

Shoaling bank

153°2'E

Always keep a proper lookout when boating.

153°0'E

Nautical information current to 28 January 2021

Numerous walking tracks

TEEWAH

153°3'E

Look up and live for power and cable crossings that may not be shown on these maps due to scale or recent construction.

For depth contour date information, refer to the Key Sheet for this guide. Note that depths may change following floods.

153°1'E

Exercise care when travelling outside suggested navigation tracks.

© Copyright The State of Queensland 2021

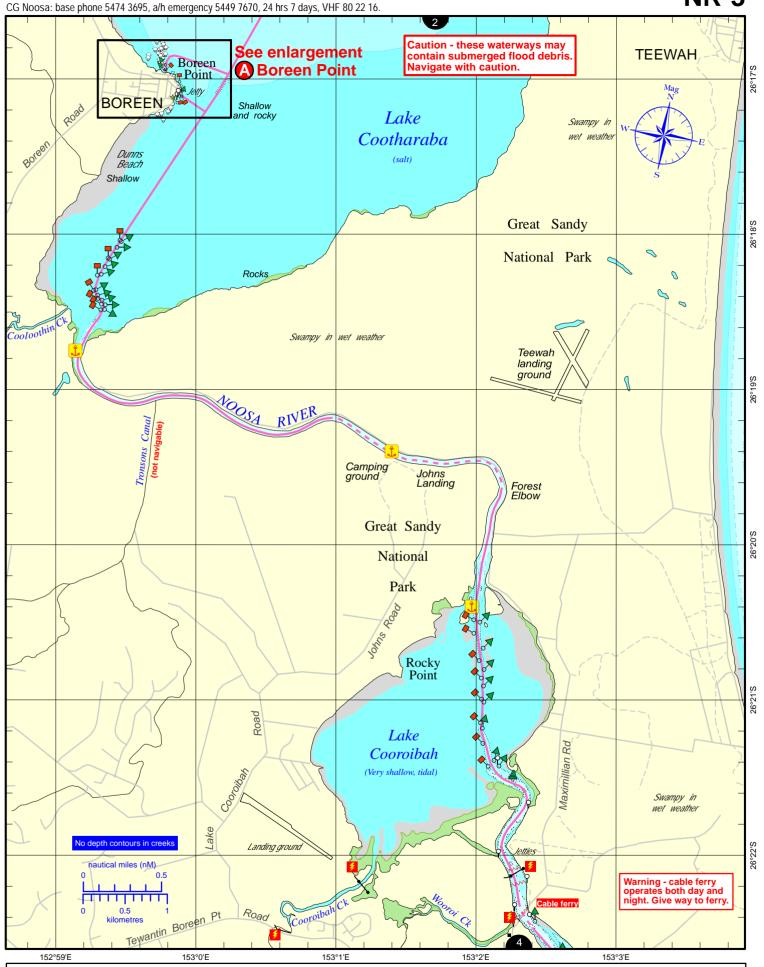
Queensland Department of Transport and Main Roads - Maritime Safety Queensland.

To reproduce any map within this series, see terms and conditions at Maritime Safety Queensland's website (www.msq.qld.gov.au)



26°16'S

Teewah Beach



Nautical information current to 28 January 2021

Look up and live for power and cable crossings that may not be shown on these maps due to scale or recent construction.

For depth contour date information, refer to the Key Sheet for this guide. Note that depths may change following floods.

Exercise care when travelling outside suggested navigation tracks.

© Copyright The State of Queensland 2021
Queensland Department of Transport and Main Roads - Maritime Safety Queensland.
To reproduce any map within this series, see terms and conditions at Maritime Safety Queensland's website (www.msq.qld.gov.au)

🗗 Queensland Government

CG Noosa: base phone 5474 3695, a/h emergency 5449 7670, 24 hrs 7 days, VHF 80 22 16.



Always keep a proper lookout when boating.

Nautical information current to 28 January 2021

Look up and live for power and cable crossings that may not be shown on these maps due to scale or recent construction.

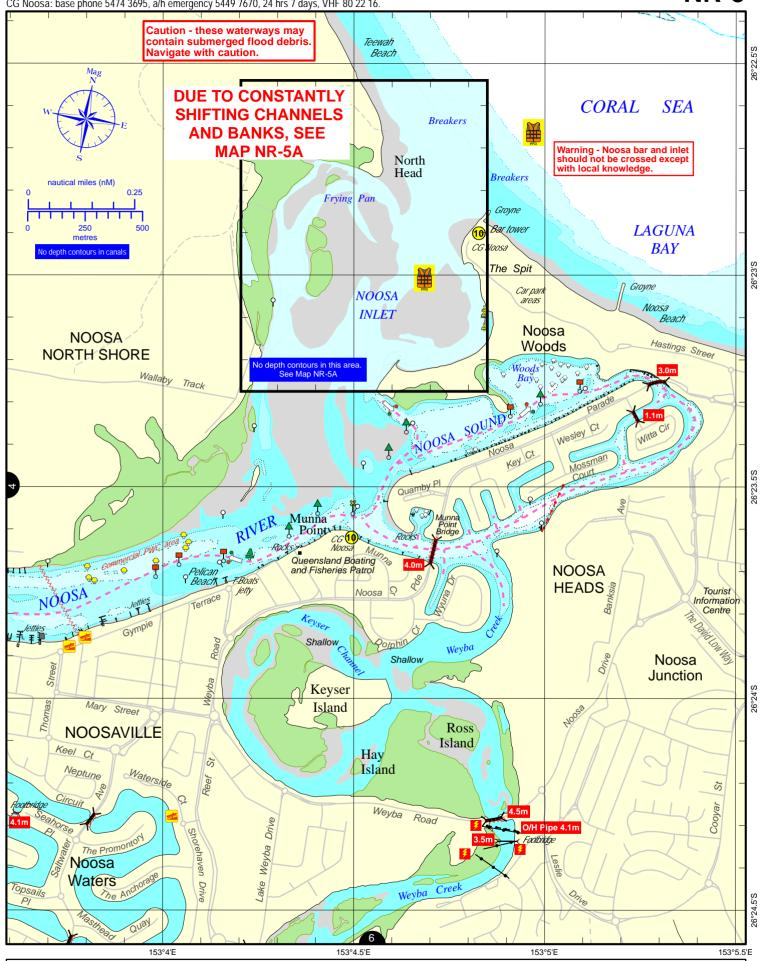
For depth contour date information, refer to the Key Sheet for this guide. Note that depths may change following floods.

Exercise care when travelling outside suggested navigation tracks.

© Copyright The State of Queensland 2021
Queensland Department of Transport and Main Roads - Maritime Safety Queensland.
To reproduce any map within this series, see terms and conditions at Maritime Safety Queensland's website (www.msq.qld.gov.au)



CG Noosa: base phone 5474 3695, a/h emergency 5449 7670, 24 hrs 7 days, VHF 80 22 16.



Always keep a proper lookout when boating.

Nautical information current to 28 January 2021

Look up and live for power and cable crossings that may not be shown on these maps due to scale or recent construction. For depth contour date information, refer to the Key Sheet for this guide. Note that depths may change following floods.

Exercise care when travelling outside suggested navigation tracks.

© Copyright The State of Queensland 2021

Queensland Department of Transport and Main Roads - Maritime Safety Queensland.

To reproduce any map within this series, see terms and conditions at Maritime Safety Queensland's website (www.msq.qld.gov.au)





Nautical information current to 28 January 2021

Look up and live for power and cable crossings that may not be shown on these maps due to scale or recent construction. For depth contour date information, refer to the Key Sheet for this guide. Note that depths may change following floods.

Exercise care when travelling outside suggested navigation tracks.

🕽 Queensland Government

①

© Copyright The State of Queensland 2021
Queensland Department of Transport and Main Roads - Maritime Safety Queensland.
To reproduce any map within this series, see terms and conditions at Maritime Safety Queensland's website (www.msq.qld.gov.au)



Nautical information current to 28 January 2021

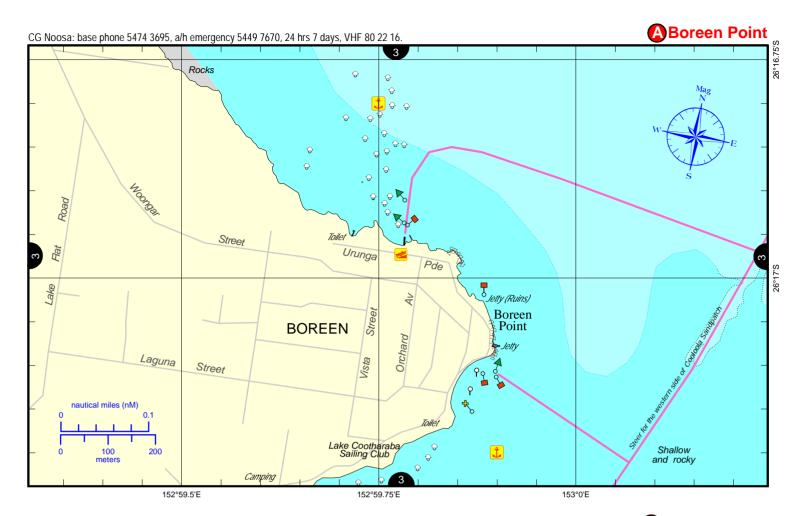
Look up and live for power and cable crossings that may not be shown on these maps due to scale or recent construction.

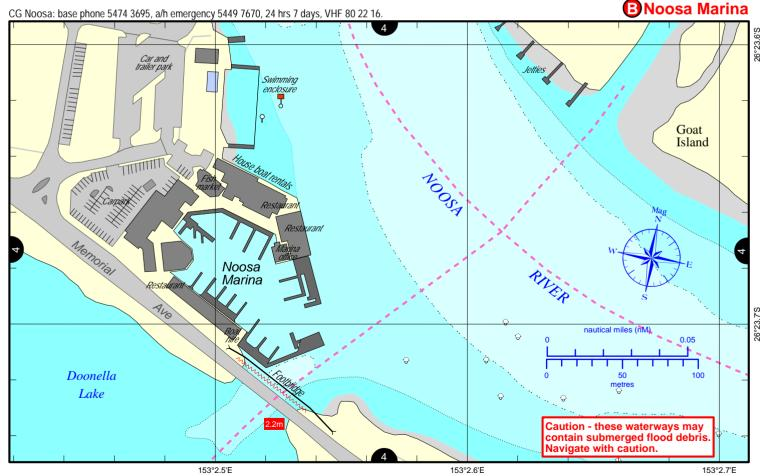
For depth contour date information, refer to the Key Sheet for this guide. Note that depths may change following floods.

Exercise care when travelling outside suggested navigation tracks.

© Copyright The State of Queensland 2021
Queensland Department of Transport and Main Roads - Maritime Safety Queensland.
To reproduce any map within this series, see terms and conditions at Maritime Safety Queensland's website (www.msq.qld.gov.au)







Nautical information current to 28 January 2021

Look up and live for power and cable crossings that may not be shown on these maps due to scale or recent construction. For depth contour date information, refer to the Key Sheet for this guide. Note that depths may change following floods.

Exercise care when travelling outside suggested navigation tracks.

© Copyright The State of Queensland 2021
Queensland Department of Transport and Main Roads - Maritime Safety Queensland.
To reproduce any map within this series, see terms and conditions at Maritime Safety Queensland's website (www.msq.qld.gov.au)

