Maritime Safety Queensland



Beacon to Beacon Guide

Hervey Bay

Published by

Maritime Safety Queensland

© Copyright The State of Queensland (Department of Transport and Main Roads) 2023



To view a copy of this licence, visit https://creativecommons.org/licenses/by/4.o/

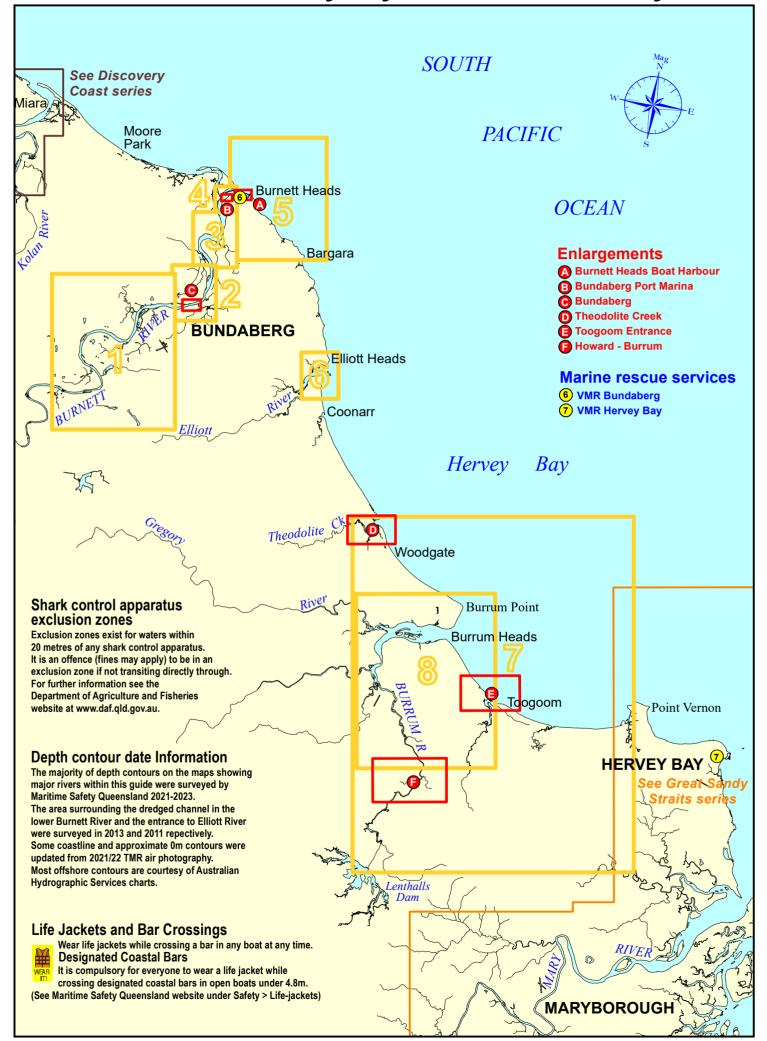
For commercial use terms and conditions

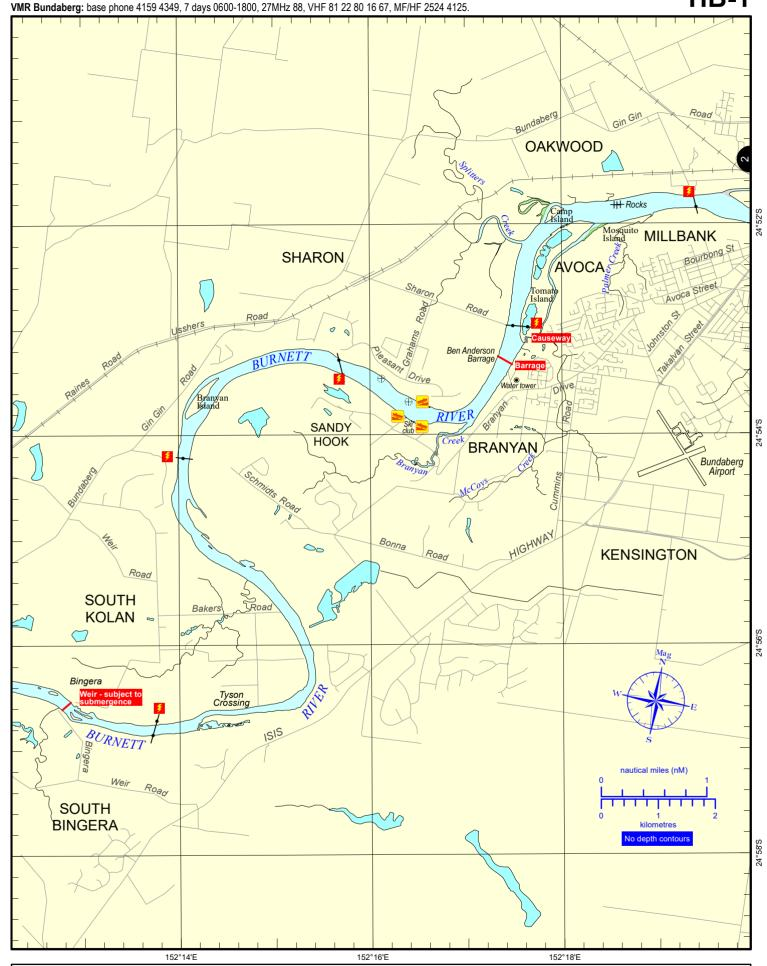
Please visit the Maritime Safety Queensland website at www.msq.qld.gov.au

'How to' use this guide

Use this Beacon to Beacon Guide with the 'How to' and legend booklet available from www.msq.qld.gov.au







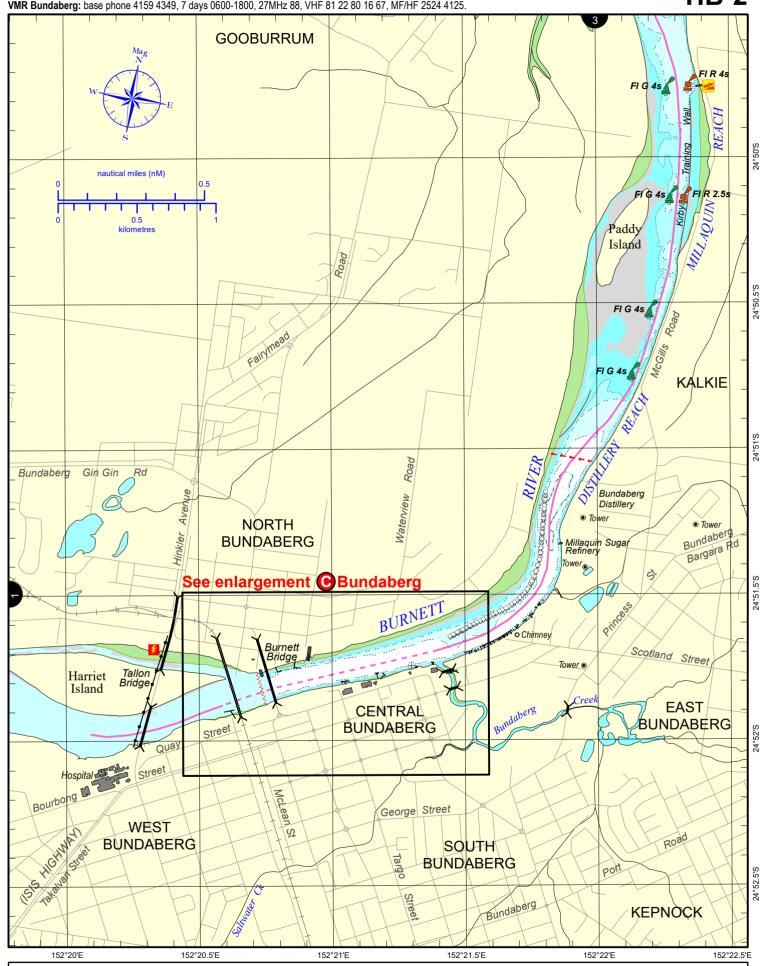
Look up and live for power and cable crossings that may not be shown on these maps due to scale or recent construction.

CAUTION: Limited or no depth contour data is available for these waters. (Refer to the Key Sheet for this guide to determine date of survey information). Note that depths may change following floods.. Exercise care when travelling outside suggested navigation tracks.

© Copyright The State of Queensland 2023
Queensland Department of Transport and Main Roads - Maritime Safety Queensland.
To reproduce any map within this series, see terms and conditions at Maritime Safety Queensland's website (www.msq.qld.gov.au)







Look up and live for power and cable crossings that may not be shown on these maps due to scale or recent construction.

CAUTION: Limited depth contour data is available for part of these waters. (Refer to the Key Sheet for this guide to determine date of survey information).

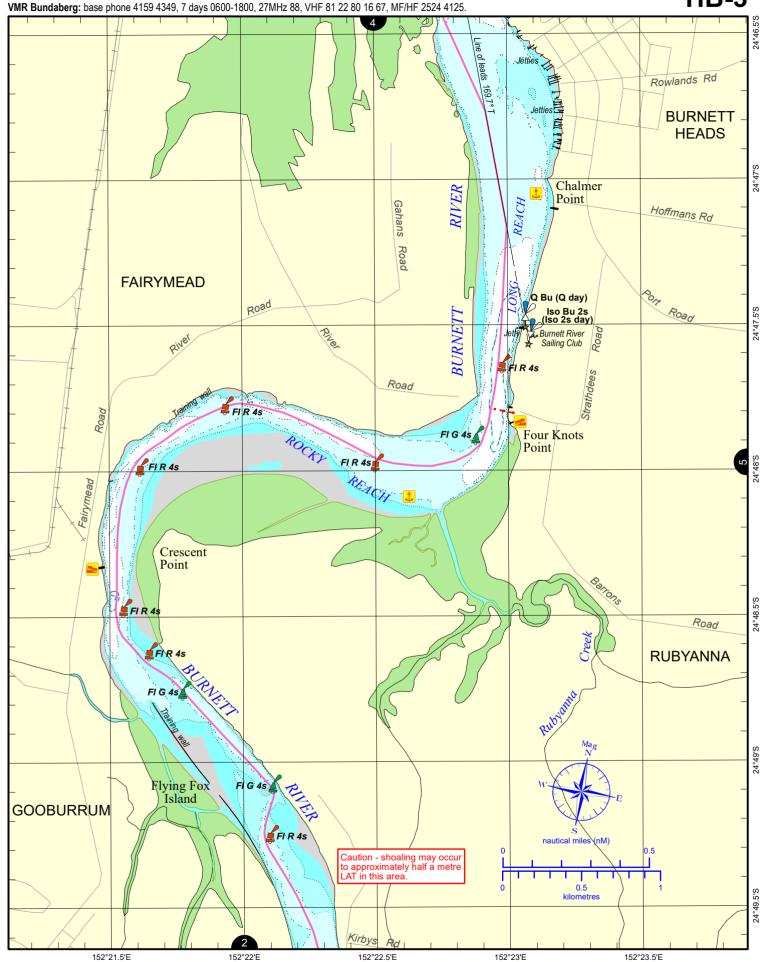
Note that depths may change following floods. Exercise care when travelling outside suggested navigation tracks.

© Copyright The State of Queensland 2023

Queensland Department of Transport and Main Roads - Maritime Safety Queensland.

To reproduce any map within this series, see terms and conditions at Maritime Safety Queensland's website (www.msq.qld.gov.au)





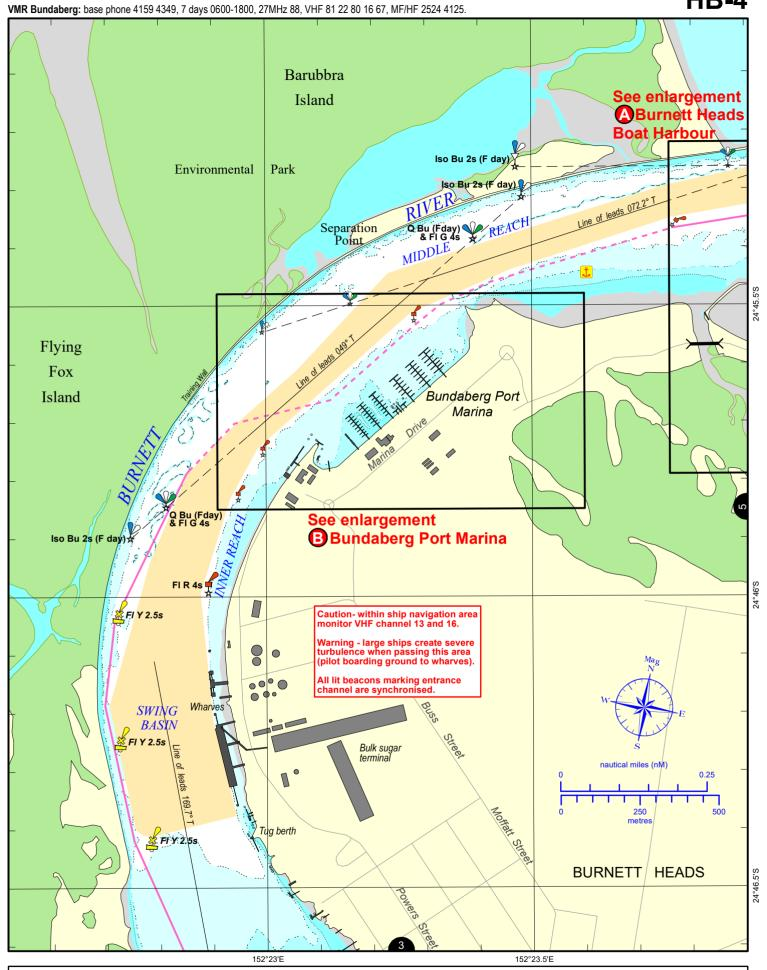
Look up and live for power and cable crossings that may not be shown on these maps due to scale or recent construction.

CAUTION: For depth contour date information, refer to the Key Sheet for this guide.

Note that depths may change following floods. Exercise care when travelling outside suggested navigation tracks.

© Copyright The State of Queensland 2023
Queensland Department of Transport and Main Roads - Maritime Safety Queensland.
To reproduce any map within this series, see terms and conditions at Maritime Safety Queensland's website (www.msq.qld.gov.au)





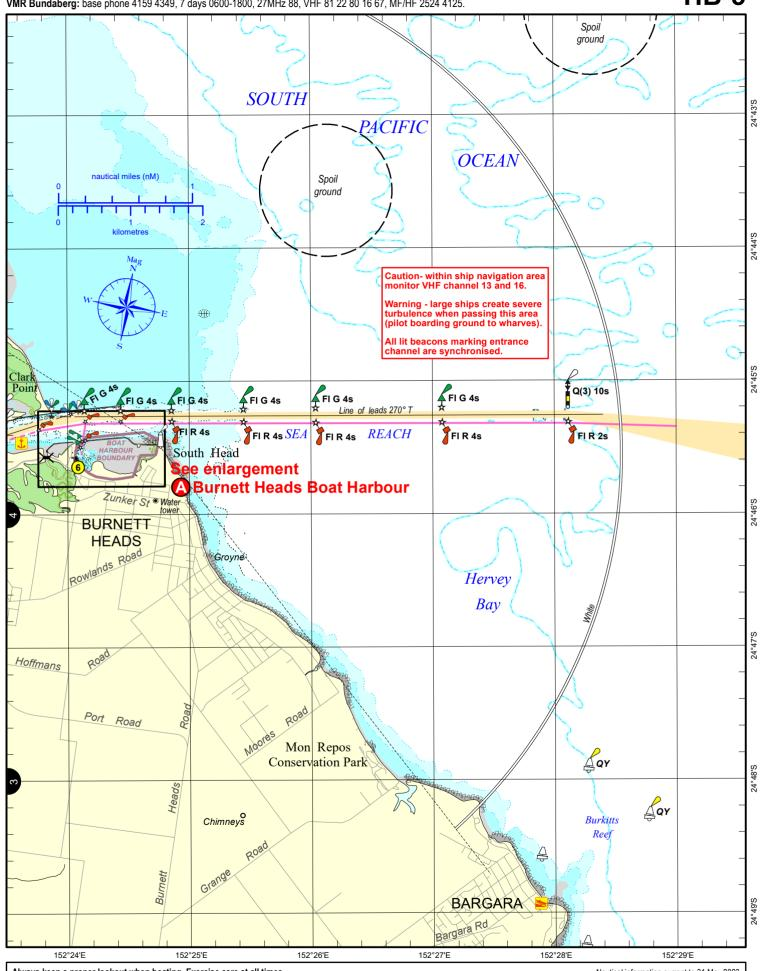
Look up and live for power and cable crossings that may not be shown on these maps due to scale or recent construction.

CAUTION: For depth contour date information, refer to the Key Sheet for this guide.

Note that depths may change following floods. Exercise care when travelling outside suggested navigation tracks.

© Copyright The State of Queensland 2023
Queensland Department of Transport and Main Roads - Maritime Safety Queensland.
To reproduce any map within this series, see terms and conditions at Maritime Safety Queensland's website (www.msq.qld.gov.au)





Look up and live for power and cable crossings that may not be shown on these maps due to scale or recent construction.

CAUTION: For depth contour date information, refer to the Key Sheet for this guide.

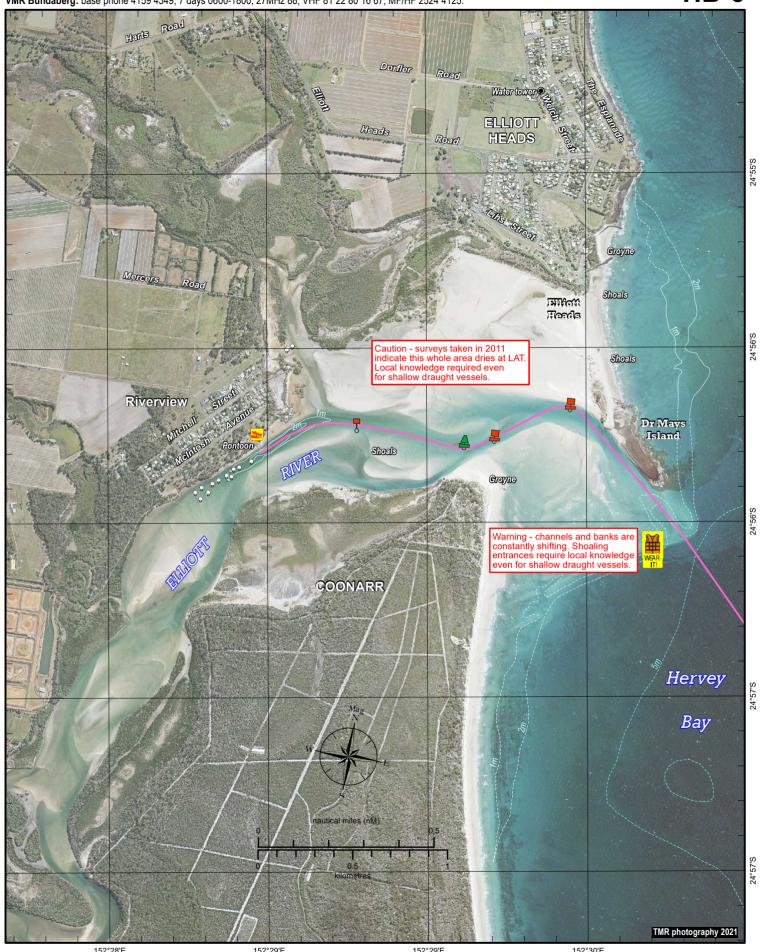
Note that depths may change following floods. Exercise care when travelling outside suggested navigation tracks.

© Copyright The State of Queensland 2023

Queensland Department of Transport and Main Roads - Maritime Safety Queensland.

To reproduce any map within this series, see terms and conditions at Maritime Safety Queensland's website (www.msq.qld.gov.au)





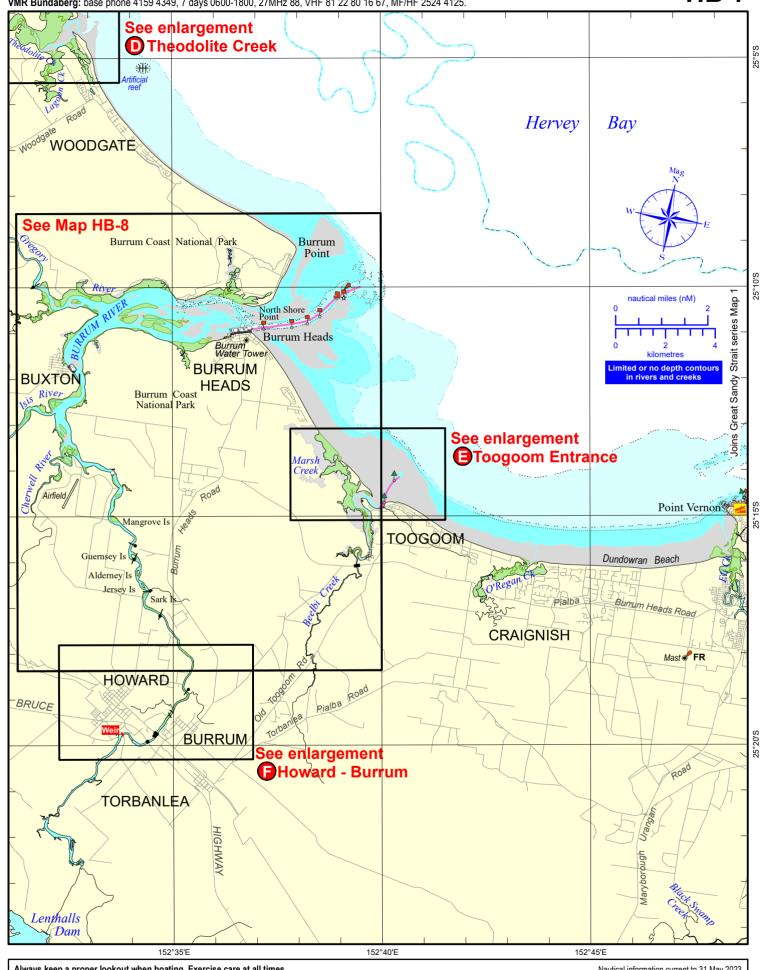
Look up and live for power and cable crossings that may not be shown on these maps due to scale or recent construction.

CAUTION: Limited or no depth contour data is available for these waters. (Refer to the Key Sheet for this guide to determine date of survey information). The latest air photo imagery (captured during 2021) is shown only as a guide. Sandbank visibility depends on the height of tide at time of image capture. Exercise care when travelling outside suggested navigation tracks.

© Copyright The State of Queensland 2023
Queensland Department of Transport and Main Roads - Maritime Safety Queensland.
To reproduce any map within this series, see terms and conditions at Maritime Safety Queensland's website (www.msq.qld.gov.au)







Look up and live for power and cable crossings that may not be shown on these maps due to scale or recent construction.

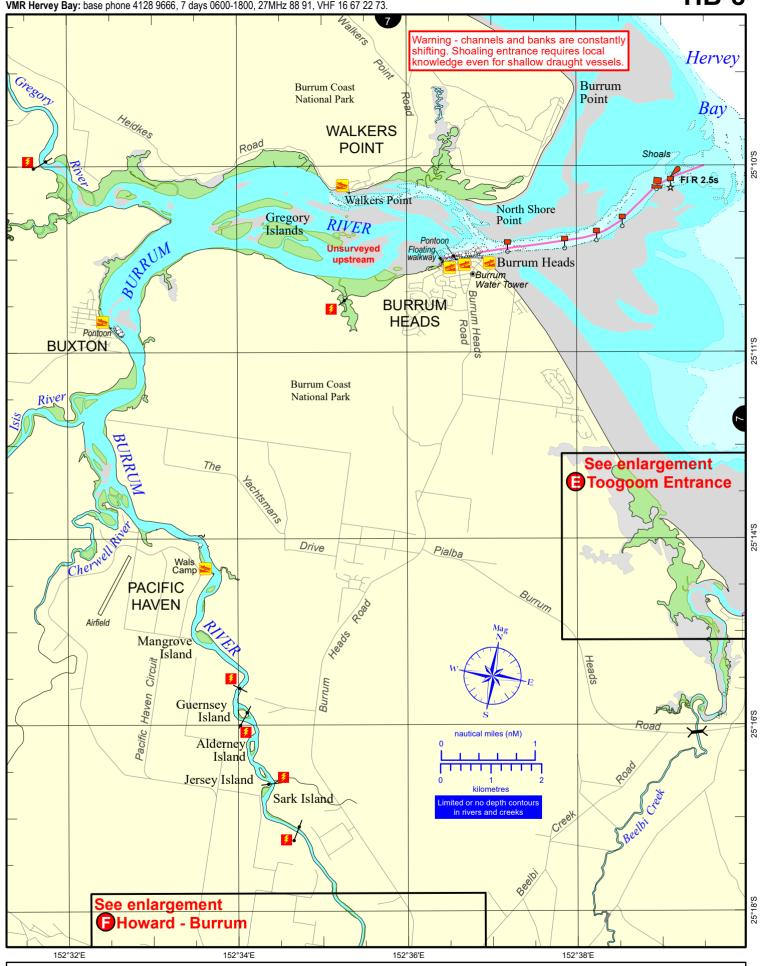
CAUTION: Limited depth contour data is available for part of these waters. (Refer to the Key Sheet for this guide to determine date of survey information).

Note that depths may change following floods. Exercise care when travelling outside suggested navigation tracks.

© Copyright The State of Queensland 2023
Queensland Department of Transport and Main Roads - Maritime Safety Queensland.
To reproduce any map within this series, see terms and conditions at Maritime Safety Queensland's website (www.msq.qld.gov.au)







Look up and live for power and cable crossings that may not be shown on these maps due to scale or recent construction.

CAUTION: Limited depth contour data is available for part of these waters. (Refer to the Key Sheet for this guide to determine date of survey information).

Note that depths may change following floods. Exercise care when travelling outside suggested navigation tracks.

© Copyright The State of Queensland 2023
Queensland Department of Transport and Main Roads - Maritime Safety Queensland.
To reproduce any map within this series, see terms and conditions at Maritime Safety Queensland's website (www.msq.qld.gov.au)





A Burnett Heads Boat Harbour VMR Bundaberg: base phone 4159 4349, 7 days 0600-1800, 27MHz 88, VHF 81 22 80 16 67, MF/HF 2524 4125. Q Bu (F day) Iso Bu 2s (F day) Line of leads 270° T **SEA REACH** Q R FIR 4s REACH MIDDLE Warning - large ships create severe Caution- within ship navigation area turbulence when passing this area monitor VHF channel 13 and 16. FIR 4s (pilot boarding ground to wharves) BOUNDARY HARBOUR BOAT Breakwater FIR 3s FI G 3s FI(4) 20s 20m 18M You who hast Warning - no public mooring within FIG Burnett Heads Boat Harbour. Car Soùth Canoe launching nark Head VMR Bundaberg 6 BOUNDARY HARBOUR Esplanade metres lones St 152°24'E 152°24.5'E

BBundaberg Port Marina VMR Bundaberg: base phone 4159 4349, 7 days 0600-1800, 27MHz 88, VHF 81 22 80 16 67, MF/HF 2524 4125. Q Bu (F day) & FI G 4s Iso Bu 2s (F day Caution- within ship navigation area monitor VHF channel 13 and 16. BURNETT INNER Bundabe Waste oil Hard Fuel QR stand Factories 24°45.8'S niles (nM) FIR 4s

Always keep a proper lookout when boating. Exercise care at all times.

Look up and live for power and cable crossings that may not be shown on these maps due to scale or recent construction.

152°23.2'E

CAUTION: For depth contour date information, refer to the Key Sheet for this guide.

152°23'E

Note that depths may change following floods. Exercise care when travelling outside suggested navigation tracks.

© Copyright The State of Queensland 2023

Queensland Department of Transport and Main Roads - Maritime Safety Queensland.

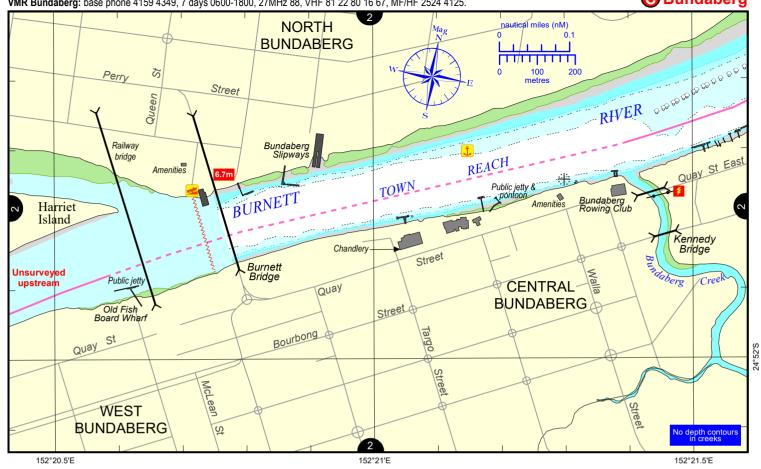
To reproduce any map within this series, see terms and conditions at Maritime Safety Queensland's website (www.msq.qld.gov.au)

Nautical information current to 31 May 2023

152°23.4'E

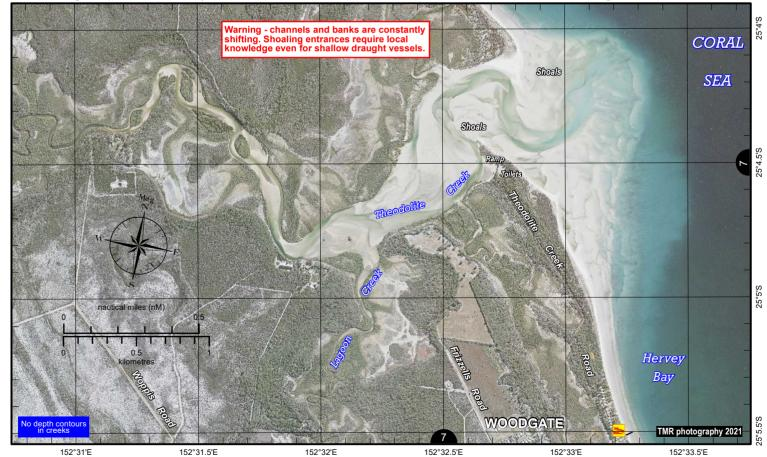






VMR Bundaberg: base phone 4159 4349, 7 days 0600-1800, 27MHz 88, VHF 81 22 80 16 67, MF/HF 2524 4125.

Theodolite Creek



Always keep a proper lookout when boating. Exercise care at all times.

Look up and live for power and cable crossings that may not be shown on these maps due to scale or recent construction.

CAUTION: Limited or no depth contour data is available for part of these waters. (Refer to the Key Sheet for this guide to determine date of survey information). The latest air photo imagery (captured during 2021) is shown only as a guide. Sandbank visibility depends on the height of tide at time of image capture. Exercise care when travelling outside suggested navigation tracks.

© Copyright The State of Queensland 2023

Queensland Department of Transport and Main Roads - Maritime Safety Queensland.

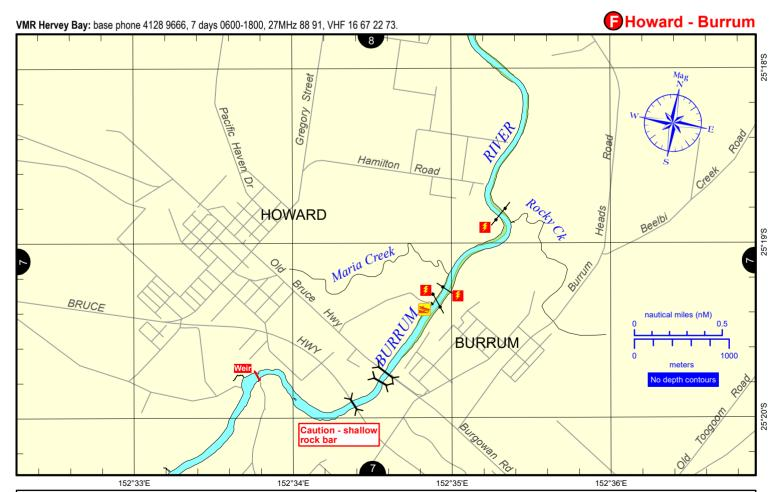
To reproduce any map within this series, see terms and conditions at Maritime Safety Queensland's website (www.msq.qld.gov.au)











Look up and live for power and cable crossings that may not be shown on these maps due to scale or recent construction.

CAUTION: Limited or no depth contour data is available for these waters. (Refer to the Key Sheet for this guide to determine date of survey information). The latest air photo imagery (captured during 2022) is shown only as a guide. Sandbank visibility depends on the height of tide at time of image capture. Exercise care when travelling outside suggested navigation tracks.

© Copyright The State of Queensland 2023
Queensland Department of Transport and Main Roads - Maritime Safety Queensland.
To reproduce any map within this series, see terms and conditions at Maritime Safety Queensland's website (www.msq.qld.gov.au)



