Maritime Safety Queensland



Beacon to Beacon Guide

Gladstone

Published by

Maritime Safety Queensland

© Copyright The State of Queensland (Department of Transport and Main Roads) 2022



To view a copy of this licence, visit https://creativecommons.org/licenses/by/4.o/

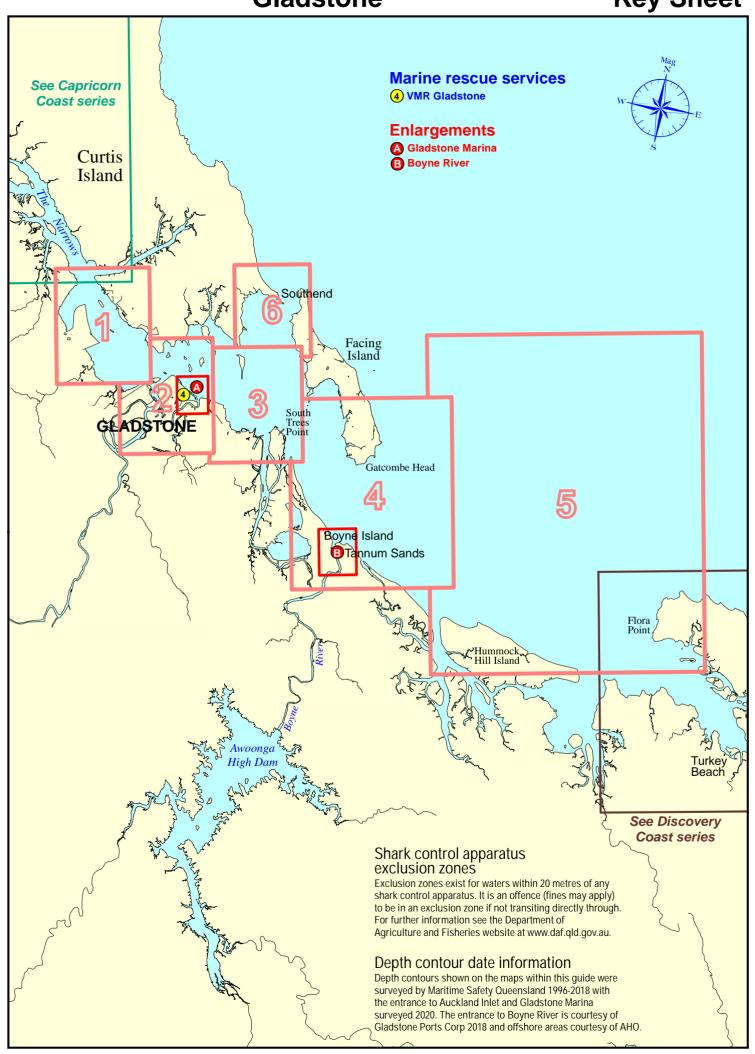
For commercial use terms and conditions

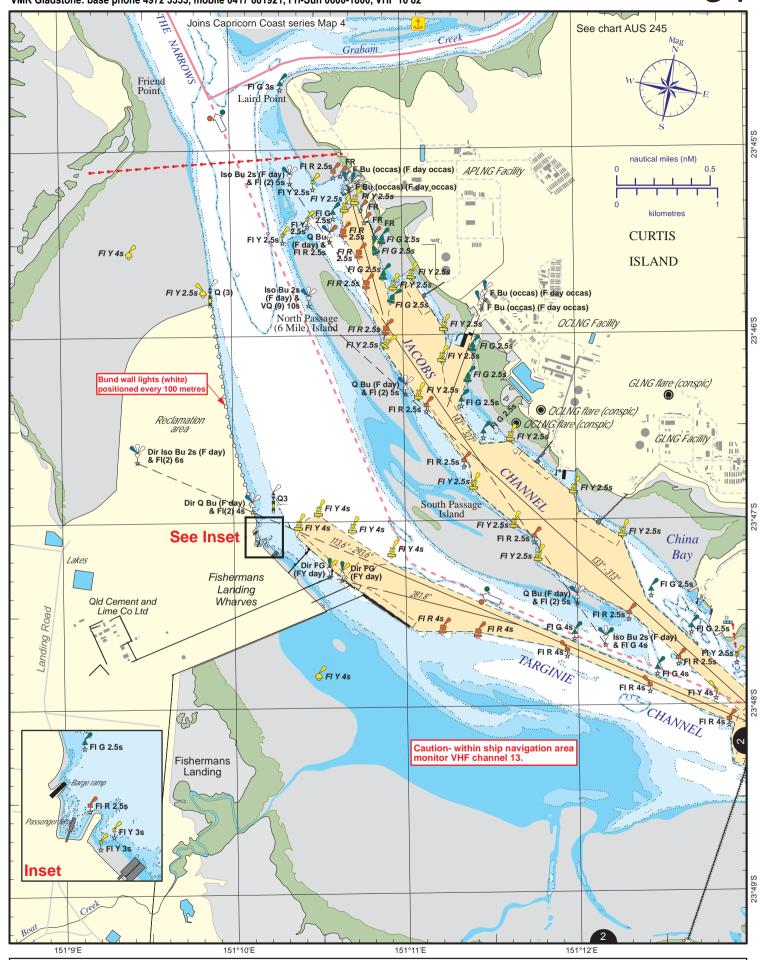
Please visit the Maritime Safety Queensland website at www.msq.qld.gov.au

'How to' use this guide

Use this Beacon to Beacon Guide with the 'How to' and legend booklet available from www.msq.qld.gov.au







Nautical information current to 24 January 2018.

Look up and live for power and cable crossings that may not be shown on these maps due to scale or recent construction.

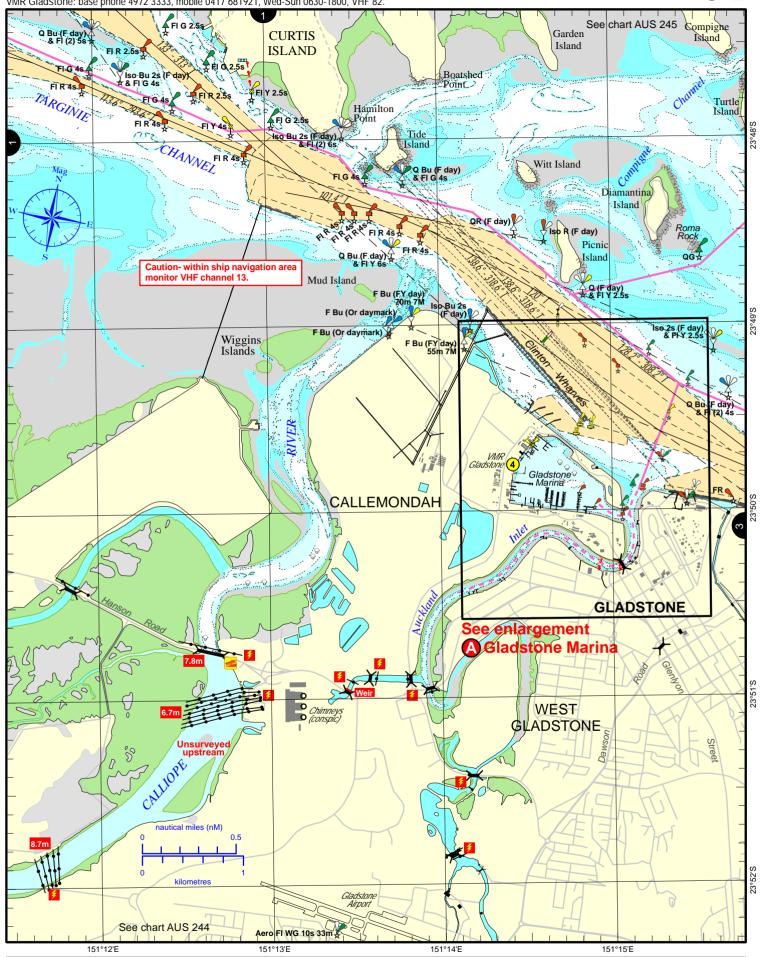
CAUTION: depth contours have not been re-surveyed in most areas since the 2011 and 2013 floods. Exercise care when travelling outside suggested navigation tracks.

© Copyright The State of Queensland 2018 Queensland Department of Transport and Main Roads - Maritime Safety Queensland.

To reproduce any map within this series, see terms and conditions at Maritime Safety Queensland's website (www.msq.qld.gov.au)



@ (§ =



Nautical information current to 4 April 2022

Look up and live for power and cable crossings that may not be shown on these maps due to scale or recent construction.

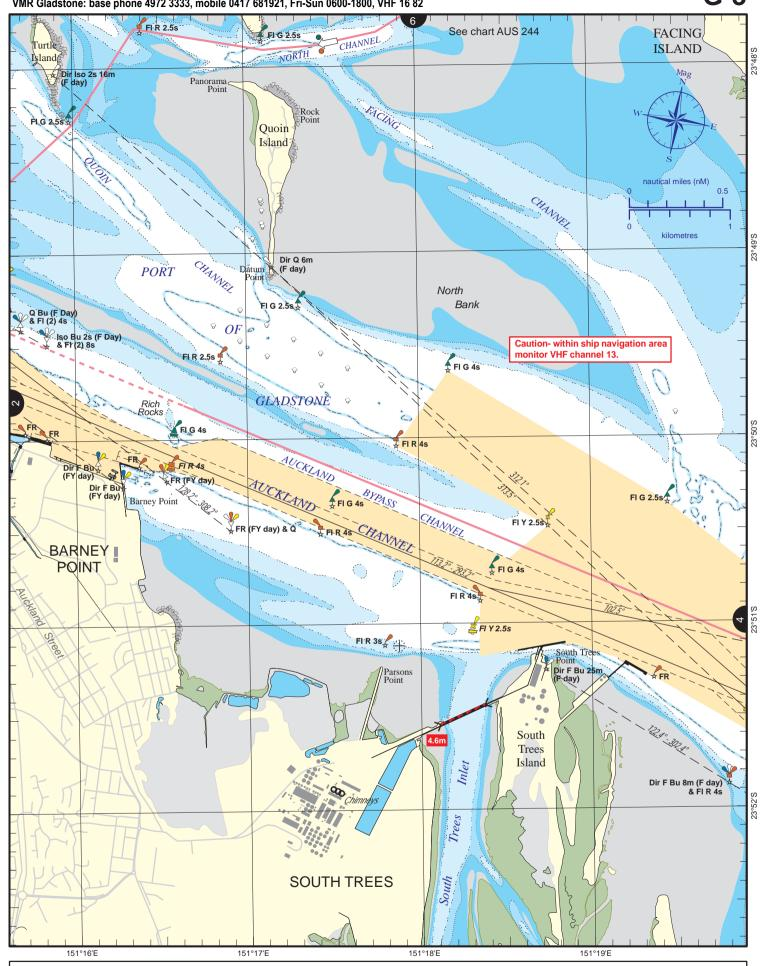
For depth contour date information, refer to the Key Sheet for this guide. Note that depths may change following floods.

Exercise care when travelling outside suggested navigation tracks.

© Copyright The State of Queensland 2022 Queensland Department of Transport and Main Roads - Maritime Safety Queensland.

🔊 Queensland Government

①



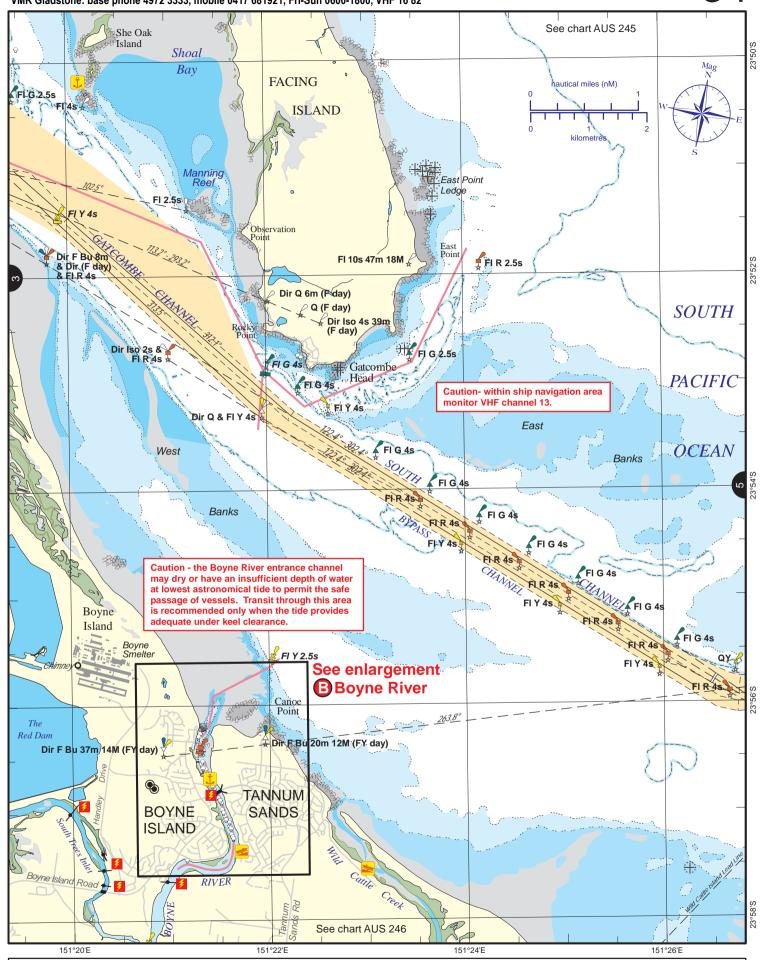
Nautical information current to 22 November 2018

Look up and live for power and cable crossings that may not be shown on these maps due to scale or recent construction.

CAUTION: depth contours have not been re-surveyed in most areas since the 2011 and 2013 floods. Exercise care when travelling outside suggested navigation tracks.

© Copyright The State of Queensland 2018
Queensland Department of Transport and Main Roads - Maritime Safety Queensland.
To reproduce any map within this series, see terms and conditions at Maritime Safety Queensland's website (www.msq.qld.gov.au)





Nautical information current to 22 November 2018

Queensland

Government

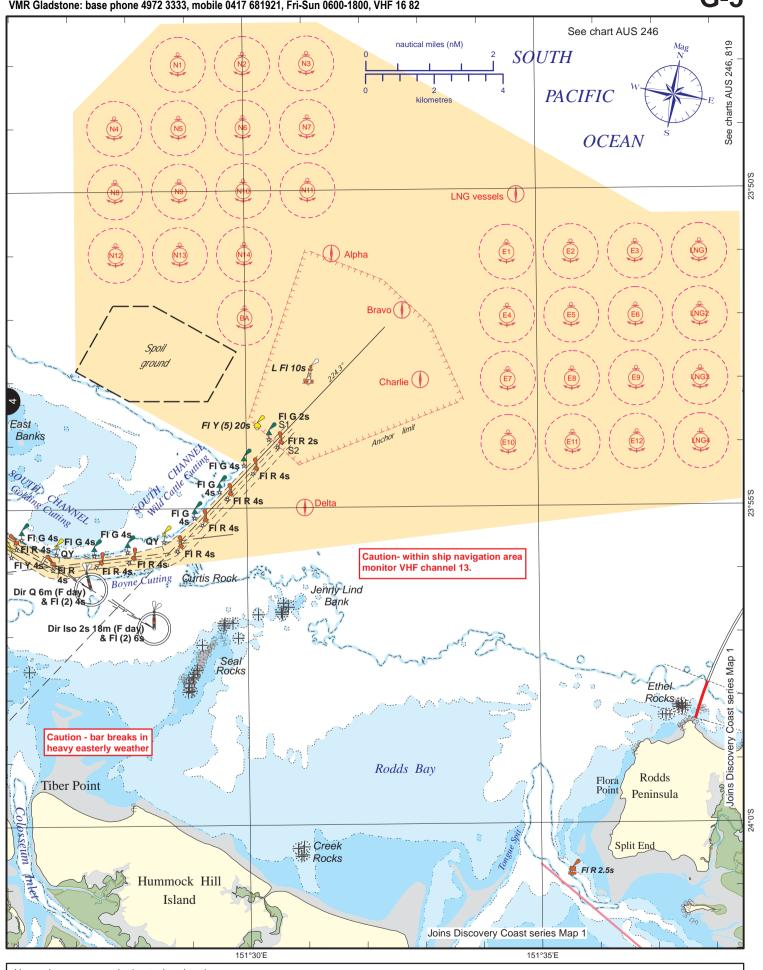
Look up and live for power and cable crossings that may not be shown on these maps due to scale or recent construction.

CAUTION: depth contours have not been re-surveyed in most areas since the 2011 and 2013 floods. Exercise care when travelling outside suggested navigation tracks.

© Copyright The State of Queensland 2018

Queensland Department of Transport and Main Roads - Maritime Safety Queensland.

To reproduce any map within this series, see terms and conditions at Maritime Safety Queensland's website (www.msq.qld.gov.au)



Nautical information current to 24 January 2018.

Look up and live for power and cable crossings that may not be shown on these maps due to scale or recent construction.

CAUTION: depth contours have not been re-surveyed in most areas since the 2011 and 2013 floods. Exercise care when travelling outside suggested navigation tracks.

© Copyright The State of Queensland 2018 Queensland Department of Transport and Main Roads - Maritime Safety Queensland.

To reproduce any map within this series, see terms and conditions at Maritime Safety Queensland's website (www.msq.qld.gov.au)





Nautical information current to 24 January 2018.

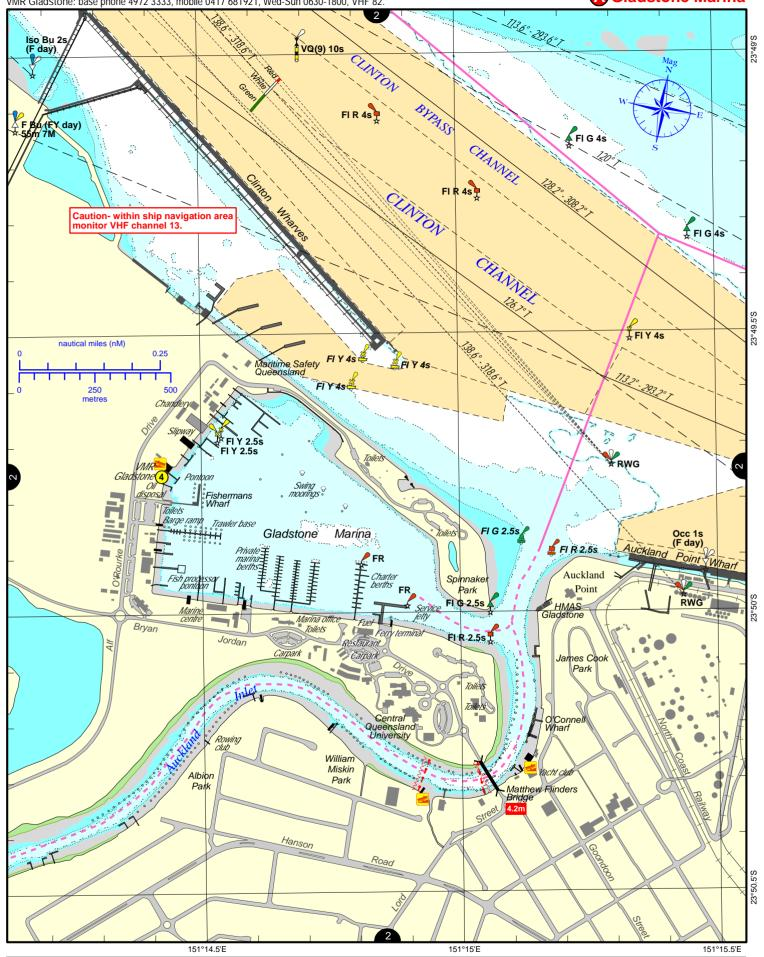
Look up and live for power and cable crossings that may not be shown on these maps due to scale or recent construction.

CAUTION: depth contours have not been re-surveyed in most areas since the 2011 and 2013 floods. Exercise care when travelling outside suggested navigation tracks.

© Copyright The State of Queensland 2018
Queensland Department of Transport and Main Roads - Maritime Safety Queensland.
To reproduce any map within this series, see terms and conditions at Maritime Safety Queensland's website (www.msq.qld.gov.au)







Look up and live for power and cable crossings that may not be shown on these maps due to scale or recent construction.

For depth contour date information, refer to the Key Sheet for this guide. Note that depths may change following floods.

Exercise care when travelling outside suggested navigation tracks.

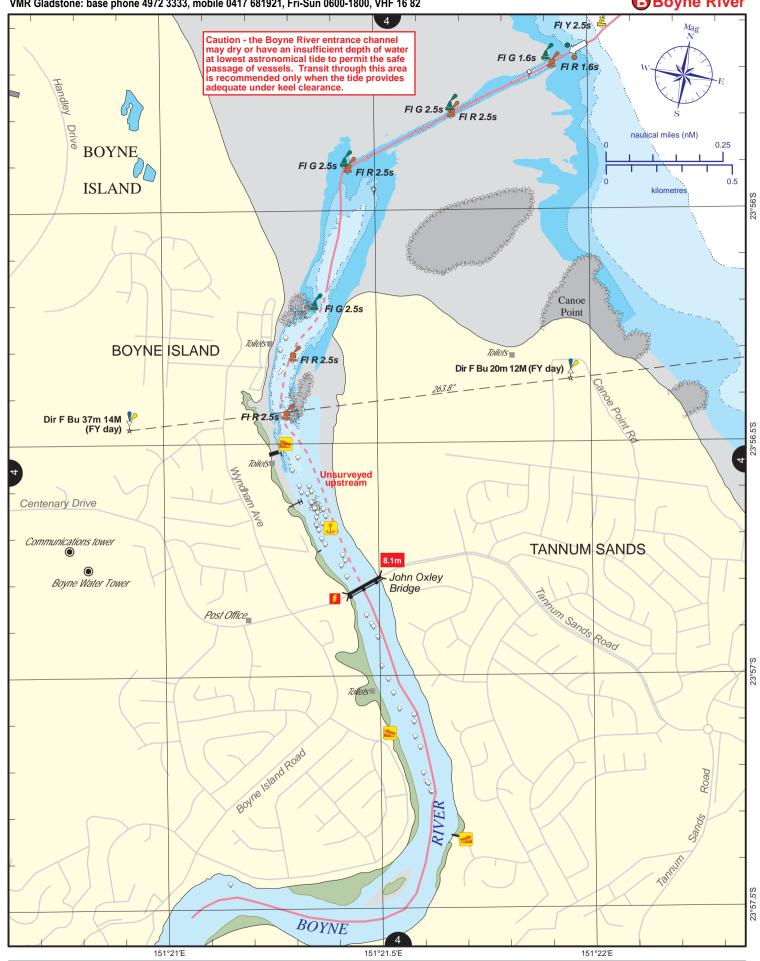
© Copyright The State of Queensland 2022 Queensland Department of Transport and Main Roads - Maritime Safety Queensland.

Nautical information current to 4 April 2022









Nautical information current to 22 November 2018

Look up and live for power and cable crossings that may not be shown on these maps due to scale or recent construction.

CAUTION: depth contours have not been re-surveyed in most areas since the 2011 and 2013 floods. Exercise care when travelling outside suggested navigation tracks.

© Copyright The State of Queensland 2018 Queensland Department of Transport and Main Roads - Maritime Safety Queensland.

To reproduce any map within this series, see terms and conditions at Maritime Safety Queensland's website (www.msq.qld.gov.au)



@**(1)** (\$) (€)