

# **Beacon to Beacon Guide**

## **Capricorn Coast**

#### **Published by**

Maritime Safety Queensland

© Copyright The State of Queensland (Department of Transport and Main Roads) 2014



To view a copy of this licence, visit http://creativecommons.org/licenses/by/3.o/au

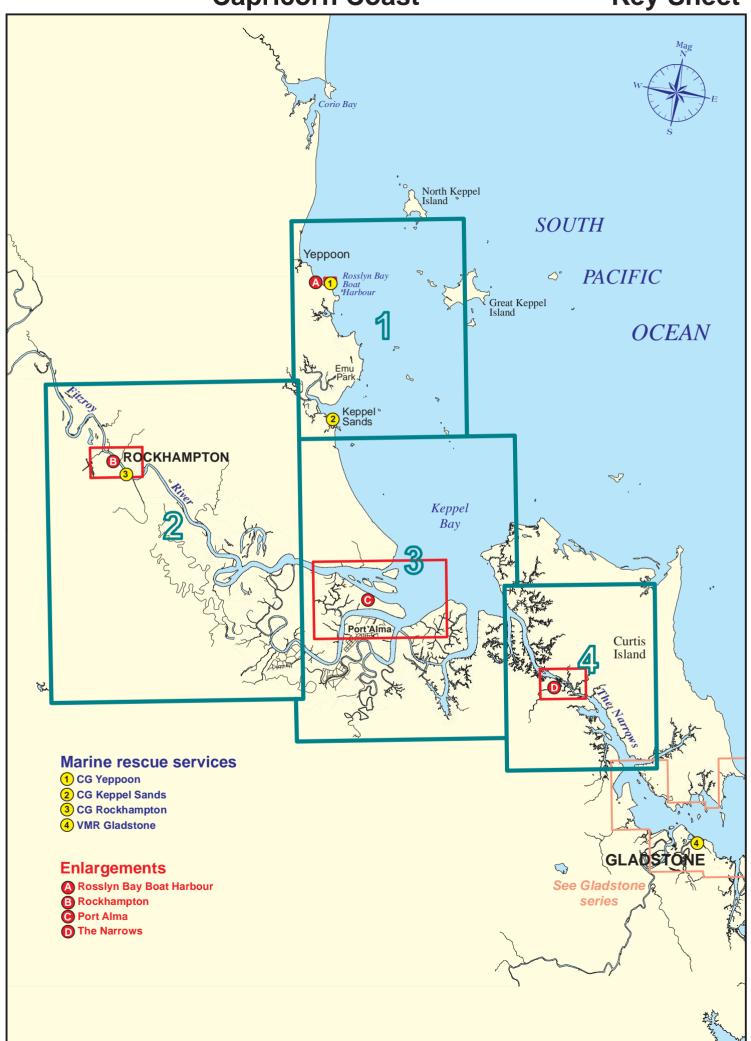
### For commercial use terms and conditions

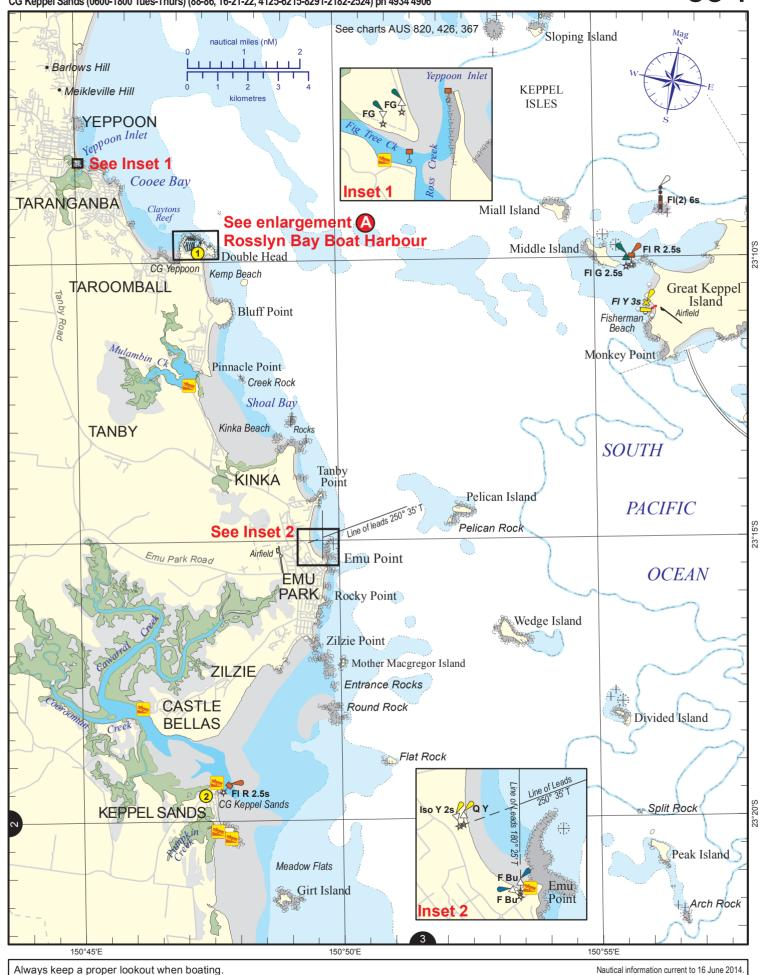
Please visit the Maritime Safety Queensland website at www.msq.qld.gov.au

#### 'How to' use this guide

Use this Beacon to Beacon Guide with the 'How to' and legend booklet available from www.msq.qld.gov.au







Nautical information current to 16 June 2014.

Queensland

Government

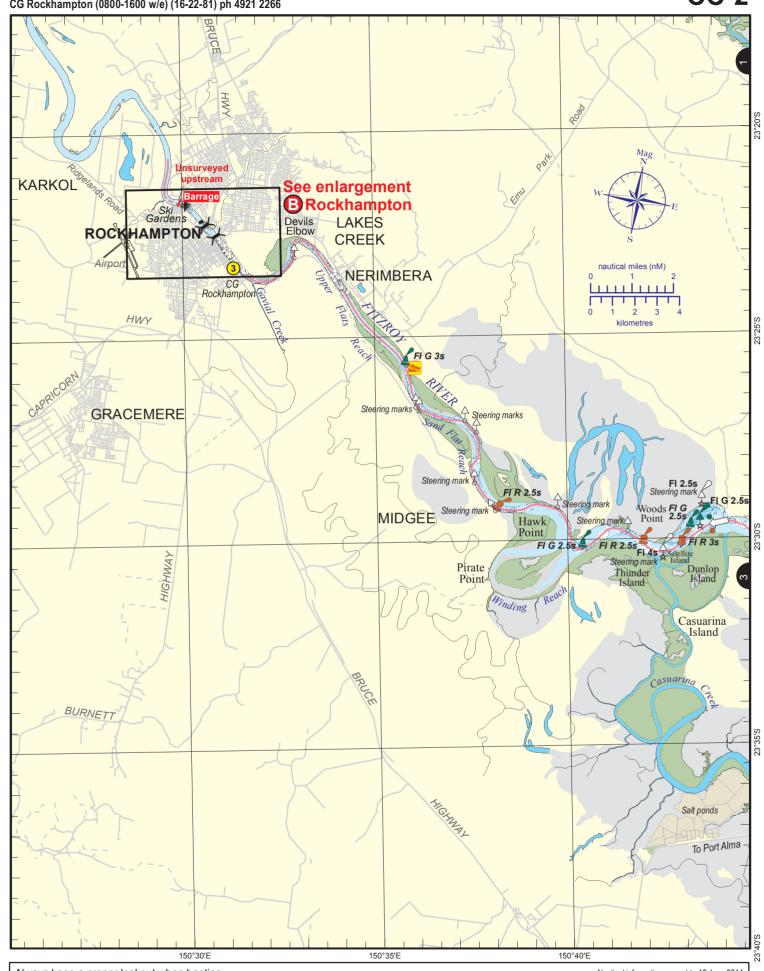
Look up and live for power and cable crossings that may not be shown on these maps due to scale or recent construction.

CAUTION: depth contours have not been re-surveyed in most areas since the 2011 and 2013 floods. Exercise care when travelling outside suggested navigation tracks.

© Copyright The State of Queensland 2014

Queensland Department of Transport and Main Roads - Maritime Safety Queensland.

To reproduce any map within this series, see terms and conditions at Maritime Safety Queensland's website (<a href="www.msq.qld.gov.au">www.msq.qld.gov.au</a>)



Always keep a proper lookout when boating.

Nautical information current to 16 June 2014.

Look up and live for power and cable crossings that may not be shown on these maps due to scale or recent construction.

CAUTION: depth contours have not been re-surveyed in most areas since the 2011 and 2013 floods. Exercise care when travelling outside suggested navigation tracks.

© Copyright The State of Queensland 2014

Queensland Department of Transport and Main Roads - Maritime Safety Queensland.

To reproduce any map within this series, see terms and conditions at Maritime Safety Queensland's website (<a href="https://www.msq.qld.gov.au">www.msq.qld.gov.au</a>)



CG Yeppoon (0600-1800 Fri--Mon) (88-86, 16-21-22, 4125-6215-8291-2182-2524) ph 4933 6600 CG Keppel Sands (0600-1800 Tues-Thurs) (88-86, 16-21-22, 4125-6215-8291-2182-2524) ph 4934 4906



Always keep a proper lookout when boating.

Nautical information current to 16 June 2014.

Look up and live for power and cable crossings that may not be shown on these maps due to scale or recent construction.

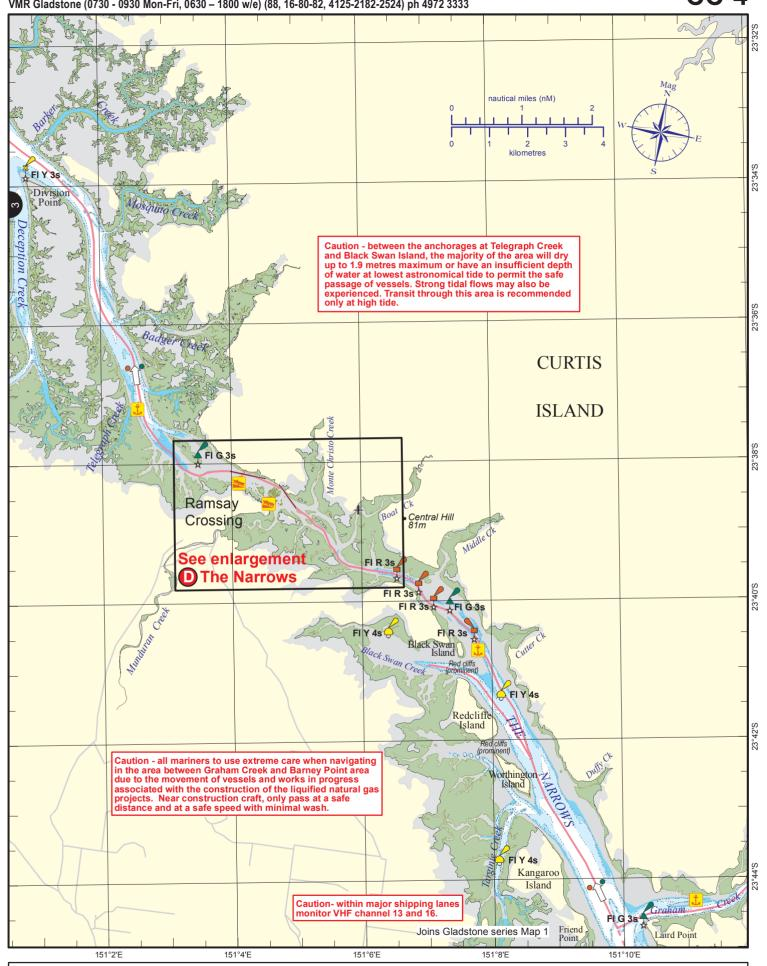
CAUTION: depth contours have not been re-surveyed in most areas since the 2011 and 2013 floods. Exercise care when travelling outside suggested navigation tracks.

© Copyright The State of Queensland 2014

Queensland Department of Transport and Main Roads - Maritime Safety Queensland.

To reproduce any map within this series, see terms and conditions at Maritime Safety Queensland's website (<a href="https://www.msq.qld.gov.au">www.msq.qld.gov.au</a>)





Always keep a proper lookout when boating.

Nautical information current to 16 June 2014.

Look up and live for power and cable crossings that may not be shown on these maps due to scale or recent construction.

CAUTION: depth contours have not been re-surveyed in most areas since the 2011 and 2013 floods. Exercise care when travelling outside suggested navigation tracks.

© Copyright The State of Queensland 2014

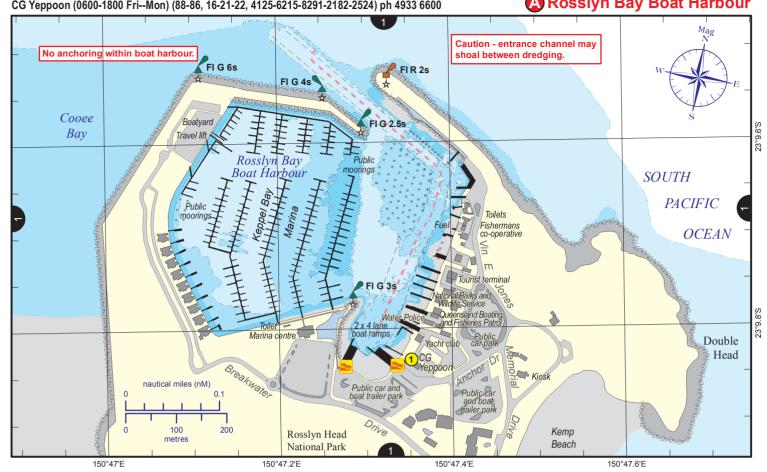
Queensland Department of Transport and Main Roads - Maritime Safety Queensland.

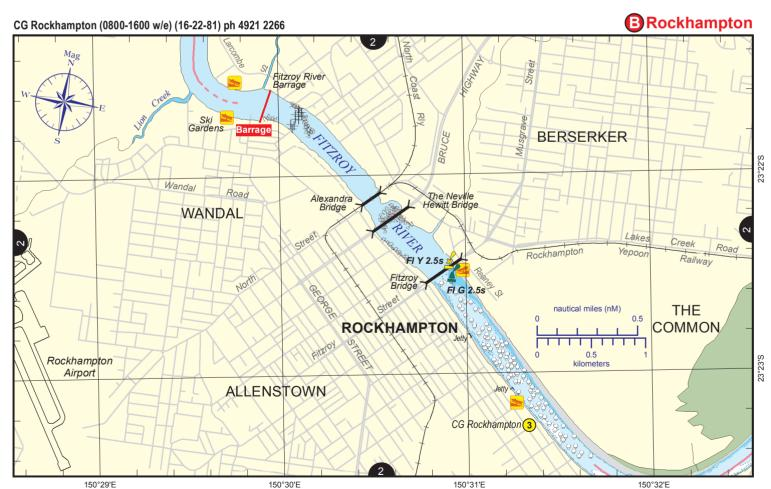
To reproduce any map within this series, see terms and conditions at Maritime Safety Queensland's website (<a href="www.msq.qld.gov.au">www.msq.qld.gov.au</a>)



**(1)** 





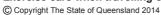


Always keep a proper lookout when boating.

Nautical information current to 16 June 2014.

Look up and live for power and cable crossings that may not be shown on these maps due to scale or recent construction.

CAUTION: depth contours have not been re-surveyed in most areas since the 2011 and 2013 floods. Exercise care when travelling outside suggested navigation tracks.

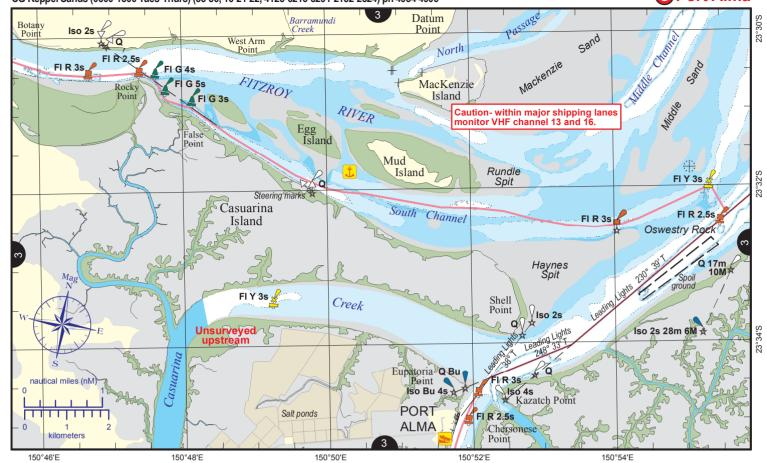


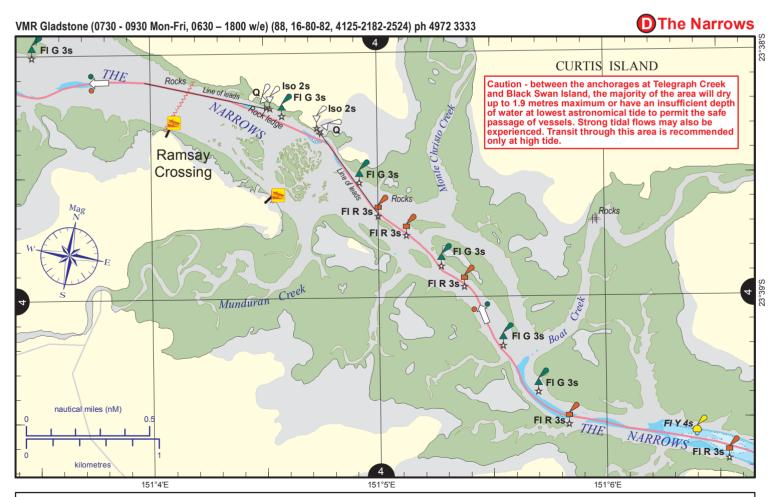
Queensland Department of Transport and Main Roads - Maritime Safety Queensland.

To reproduce any map within this series, see terms and conditions at Maritime Safety Queensland's website (<a href="www.msq.qld.gov.au">www.msq.qld.gov.au</a>)









Always keep a proper lookout when boating

Nautical information current to 16 June 2014.

Look up and live for power and cable crossings that may not be shown on these maps due to scale or recent construction.

CAUTION: depth contours have not been re-surveyed in most areas since the 2011 and 2013 floods.  $\label{eq:case_expectation} \textbf{Exercise care when travelling outside suggested navigation tracks}.$ 

© Copyright The State of Queensland 2014

Queensland Department of Transport and Main Roads - Maritime Safety Queensland.

To reproduce any map within this series, see terms and conditions at Maritime Safety Queensland's website (<a href="www.msq.qld.gov.au">www.msq.qld.gov.au</a>)

