

Beacon to Beacon Guide

Discovery Coast

Published by

Maritime Safety Queensland

© Copyright The State of Queensland (Department of Transport and Main Roads) 2022



To view a copy of this licence, visit https://creativecommons.org/licenses/by/4.o/

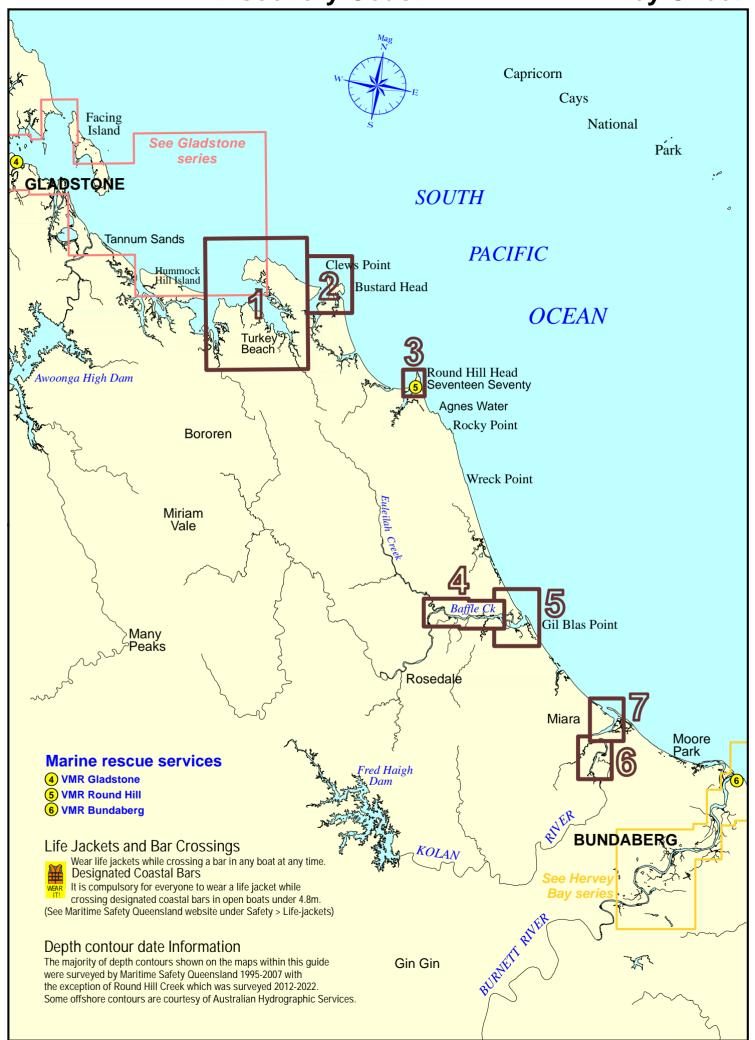
For commercial use terms and conditions

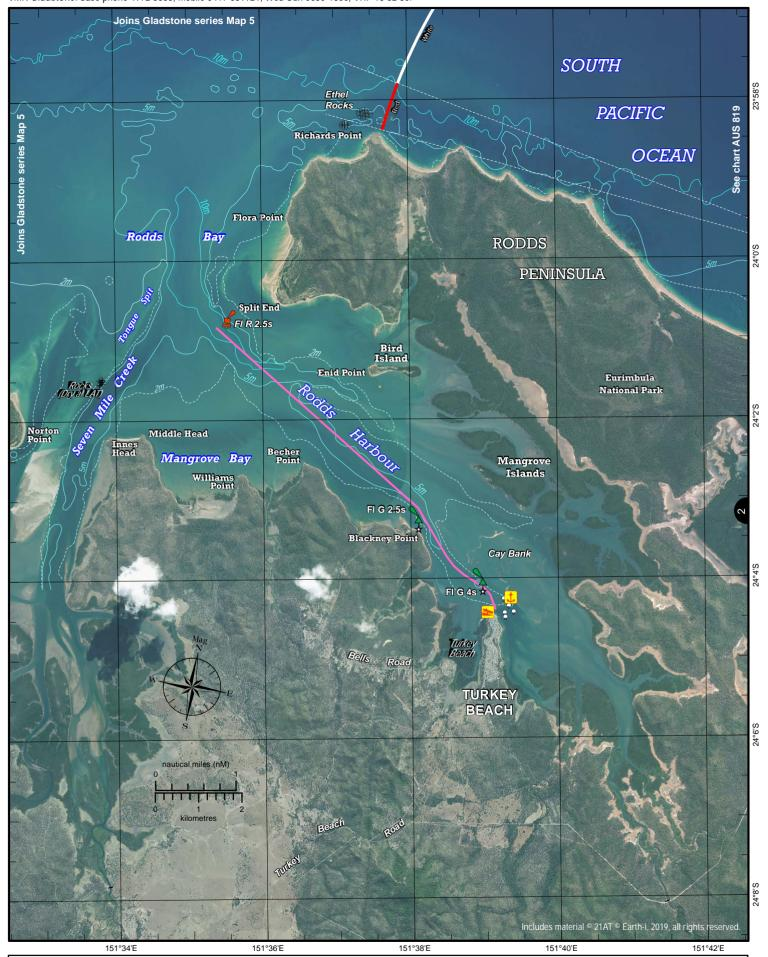
Please visit the Maritime Safety Queensland website at www.msq.qld.gov.au

'How to' use this guide

Use this Beacon to Beacon Guide with the 'How to' and legend booklet available from www.msq.qld.gov.au







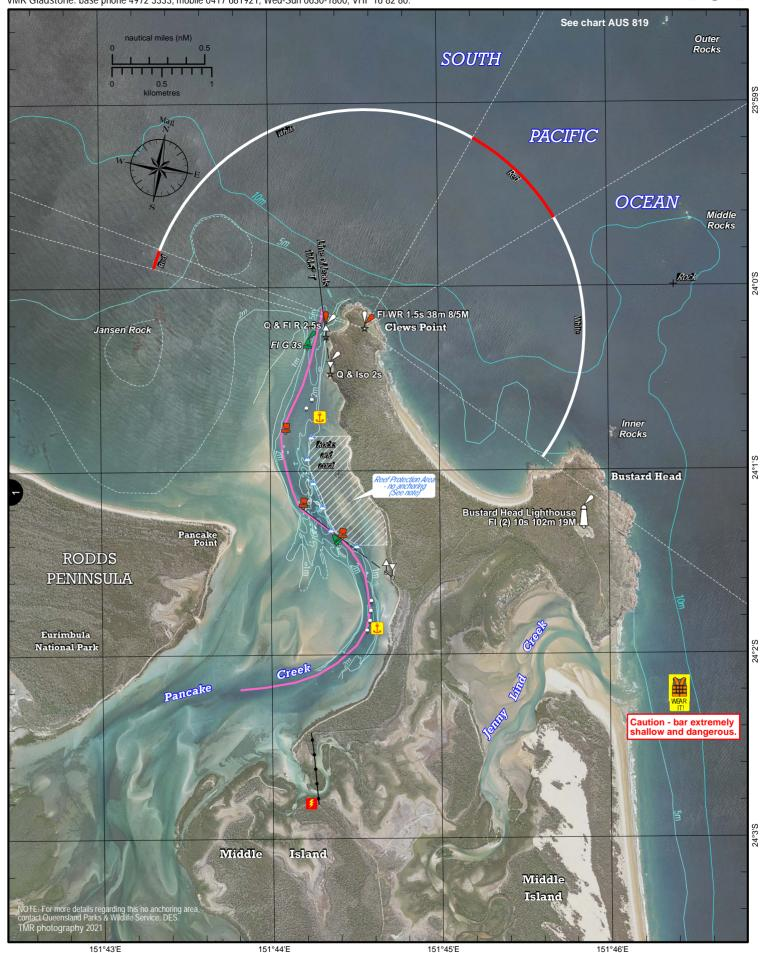
Look up and live for power and cable crossings that may not be shown on these maps due to scale or recent construction.

CAUTION: Limited or no depth contour data is available for these waters. (Refer to the Key Sheet for this guide to determine date of survey information). The latest satellite imagery (captured during 2018) is shown only as a guide. Sandbank visibility depends on the height of tide at time of image capture. Exercise care when travelling outside suggested navigation tracks.

© Copyright The State of Queensland 2022
Queensland Department of Transport and Main Roads - Maritime Safety Queensland.
To reproduce any map within this series, see terms and conditions at Maritime Safety Queensland's website (www.msq.qld.gov.au)







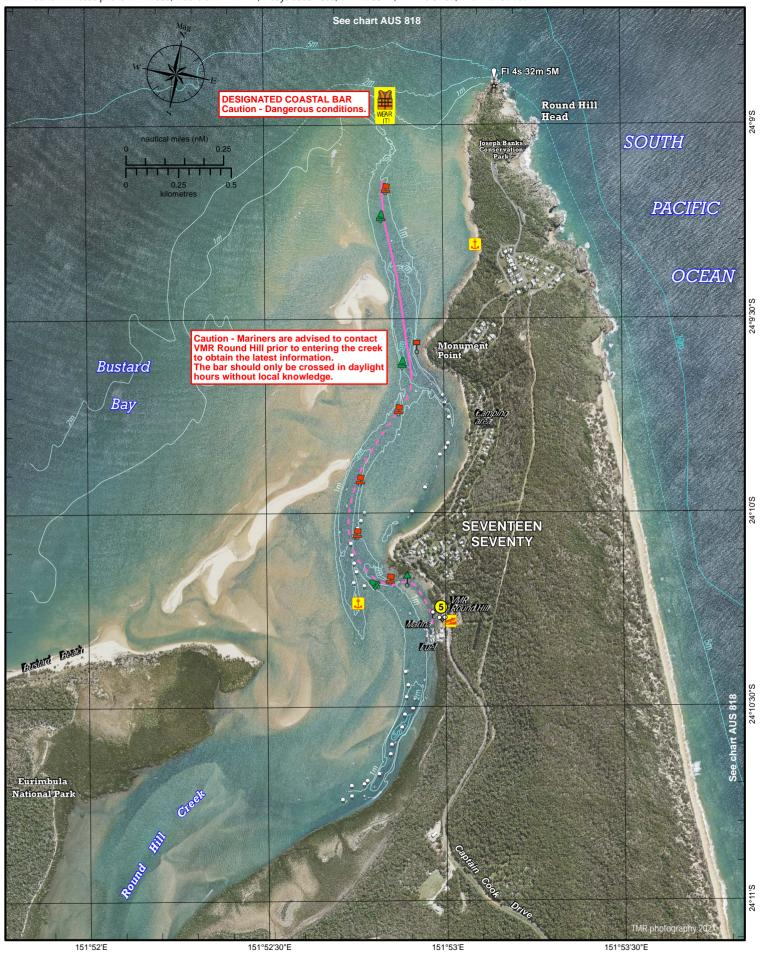
Look up and live for power and cable crossings that may not be shown on these maps due to scale or recent construction.

CAUTION: Limited or no depth contour data is available for these waters. (Refer to the Key Sheet for this guide to determine date of survey information). The latest air photo imagery (captured during 2021) is shown only as a guide. Sandbank visibility depends on the height of tide at time of image capture. Exercise care when travelling outside suggested navigation tracks.

© Copyright The State of Queensland 2022
Queensland Department of Transport and Main Roads - Maritime Safety Queensland.
To reproduce any map within this series, see terms and conditions at Maritime Safety Queensland's website (www.msq.qld.gov.au)







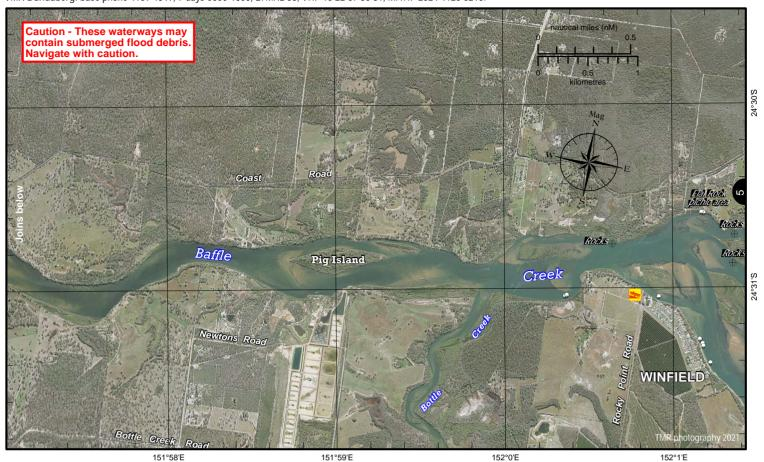
Look up and live for power and cable crossings that may not be shown on these maps due to scale or recent construction.

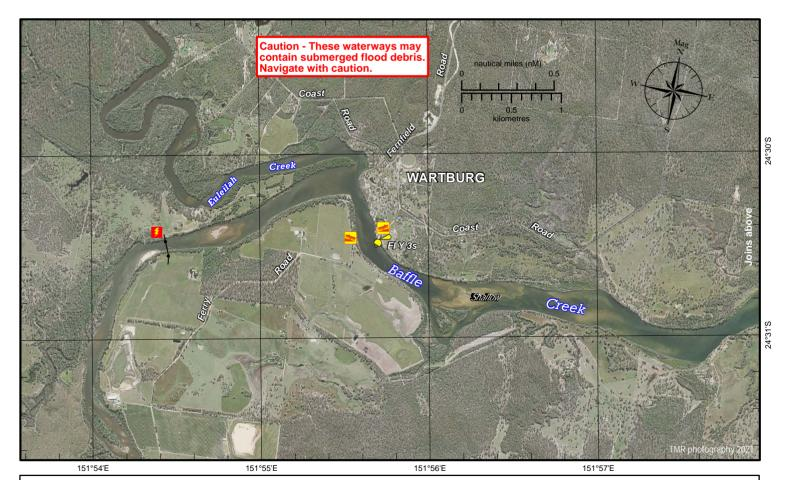
CAUTION: Limited or no depth contour data is available for these waters. (Refer to the Key Sheet for this guide to determine date of survey information). The latest air photo imagery (captured during 2021) is shown only as a guide. Sandbank visibility depends on the height of tide at time of image capture. Exercise care when travelling outside suggested navigation tracks.

© Copyright The State of Queensland 2022
Queensland Department of Transport and Main Roads - Maritime Safety Queensland.
To reproduce any map within this series, see terms and conditions at Maritime Safety Queensland's website (www.msq.qld.gov.au)









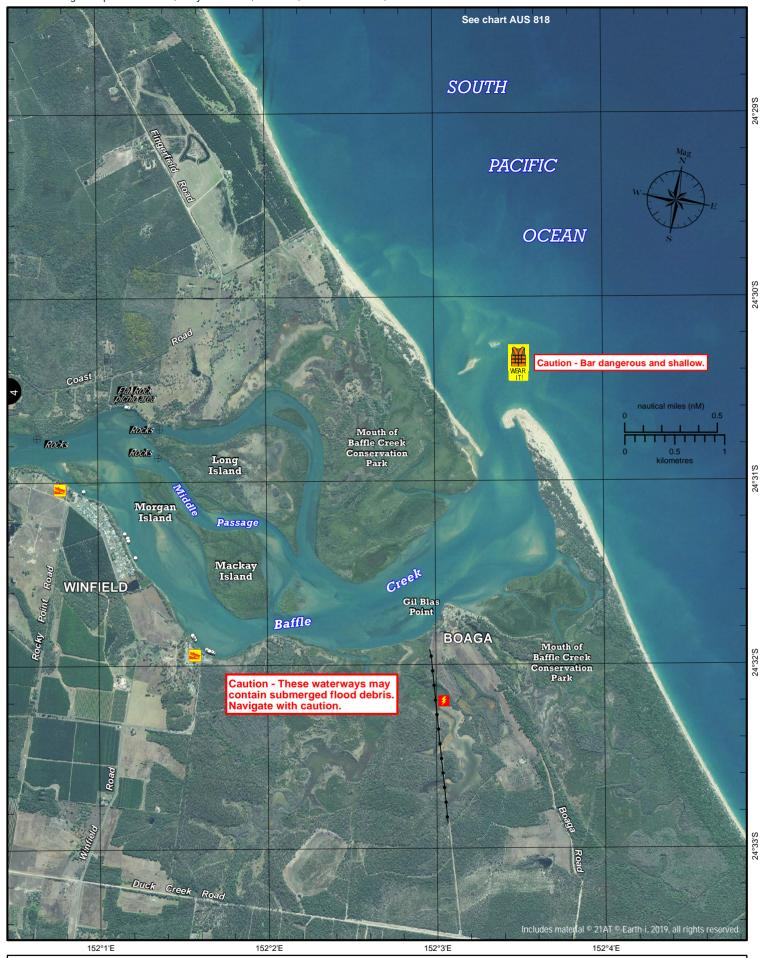
Look up and live for power and cable crossings that may not be shown on these maps due to scale or recent construction.

CAUTION: Limited or no depth contour data is available for these waters. (Refer to the Key Sheet for this guide to determine date of survey information). The latest air photo imagery (captured during 2021) is shown only as a guide. Sandbank visibility depends on the height of tide at time of image capture. Exercise care when travelling outside suggested navigation tracks.

© Copyright The State of Queensland 2022
Queensland Department of Transport and Main Roads - Maritime Safety Queensland.
To reproduce any map within this series, see terms and conditions at Maritime Safety Queensland's website (www.msq.qld.gov.au)







Look up and live for power and cable crossings that may not be shown on these maps due to scale or recent construction.

CAUTION: Limited or no depth contour data is available for these waters. (Refer to the Key Sheet for this guide to determine date of survey information). The latest satellite imagery (captured during 2018) is shown only as a guide. Sandbank visibility depends on the height of tide at time of image capture. Exercise care when travelling outside suggested navigation tracks.

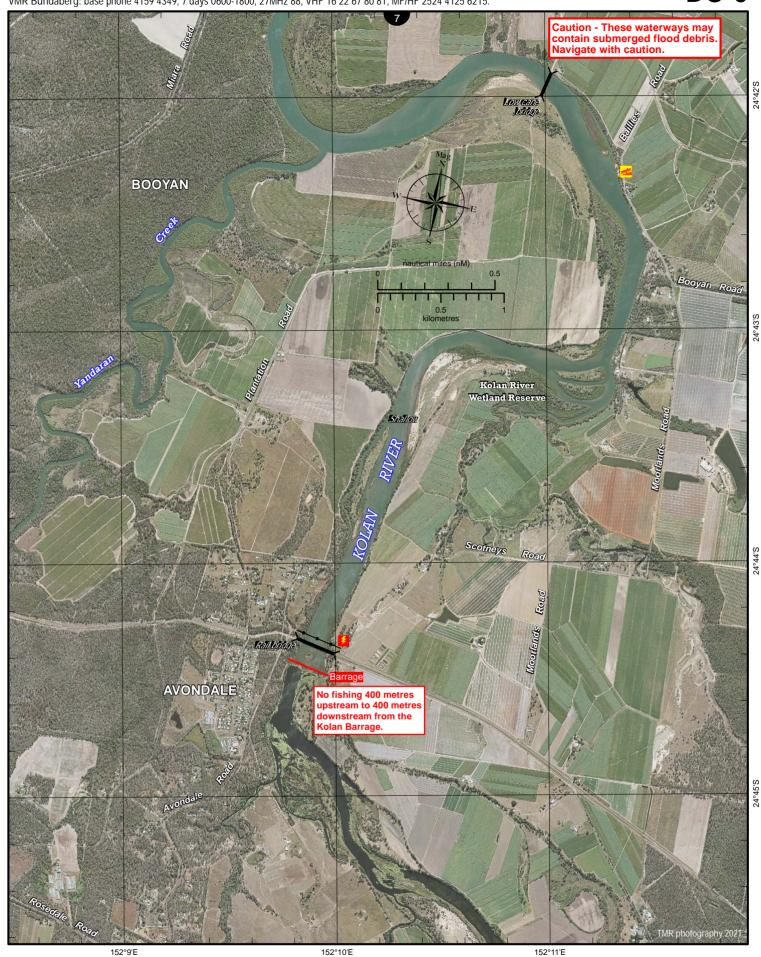
© Copyright The State of Queensland 2022

Queensland Department of Transport and Main Roads - Maritime Safety Queensland.

To reproduce any map within this series, see terms and conditions at Maritime Safety Queensland's website (www.msq.qld.gov.au)







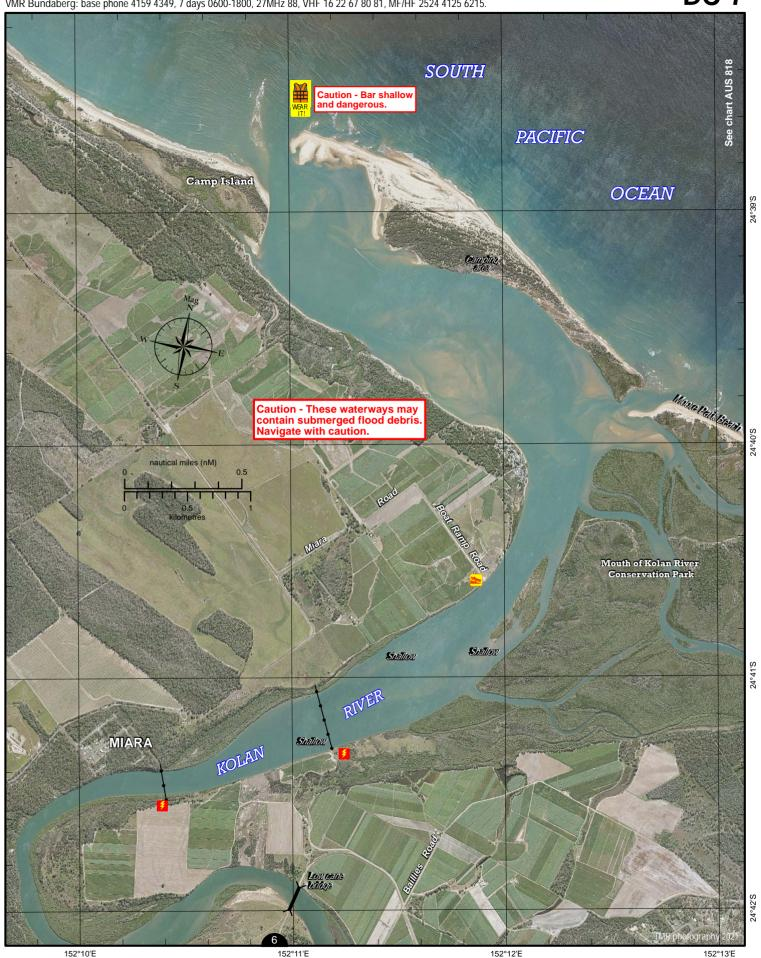
Always keep a proper lookout when boating. Exercise care at all times. Look up and live for power and cable crossings that may not be shown on these maps due to scale or recent construction.

CAUTION: Limited or no depth contour data is available for these waters. (Refer to the Key Sheet for this guide to determine date of survey information). The latest air photo imagery (captured during 2021) is shown only as a guide. Sandbank visibility depends on the height of tide at time of image capture. Exercise care when travelling outside suggested navigation tracks.

© Copyright The State of Queensland 2022
Queensland Department of Transport and Main Roads - Maritime Safety Queensland.
To reproduce any map within this series, see terms and conditions at Maritime Safety Queensland's website (www.msq.qld.gov.au)







Look up and live for power and cable crossings that may not be shown on these maps due to scale or recent construction.

CAUTION: Limited or no depth contour data is available for these waters. (Refer to the Key Sheet for this guide to determine date of survey information). The latest air photo imagery (captured during 2021) is shown only as a guide. Sandbank visibility depends on the height of tide at time of image capture. Exercise care when travelling outside suggested navigation tracks.

© Copyright The State of Queensland 2022
Queensland Department of Transport and Main Roads - Maritime Safety Queensland.
To reproduce any map within this series, see terms and conditions at Maritime Safety Queensland's website (www.msq.qld.gov.au)



